This is the accepted manuscript version of the contribution published as:


Orlowski, N., Rinderer, M., Dubbert, M., Ceperley, N., Hrachowitz, M., Gessler, A., Rothfuss, Y., Sprenger, M., **Heidbüchel, I.**, Kübert, A., Beyer, M., Zuecco, G., McCarter, C. (2023):

Challenges in studying water fluxes within the soil-plant-atmosphere continuum: A tracerbased perspective on pathways to progress *Sci. Total Environ.* **881**, art. 163510

The publisher's version is available at:

https://doi.org/10.1016/j.scitotenv.2023.163510

Challenges in studying water fluxes within the soil-plantatmosphere continuum: A tracer-based perspective on pathways to progress



Natalie Orlowski, Michael Rinderer, Maren Dubbert, Natalie Ceperley, Markus Hrachowitz, Arthur Gessler, Youri Rothfuss, Matthias Sprenger, Ingo Heidbüchel, Angelika Kübert, Matthias Beyer, Giulia Zuecco, Colin McCarter

PII:	\$0048-9697(23)02129-0
DOI:	https://doi.org/10.1016/j.scitotenv.2023.163510
Reference:	STOTEN 163510
To appear in:	Science of the Total Environment
Received date:	20 January 2023
Revised date:	4 April 2023
Accepted date:	10 April 2023

Please cite this article as: N. Orlowski, M. Rinderer, M. Dubbert, et al., Challenges in studying water fluxes within the soil-plant-atmosphere continuum: A tracer-based perspective on pathways to progress, *Science of the Total Environment* (2023), https://doi.org/10.1016/j.scitotenv.2023.163510

This is a PDF file of an article that has undergone enhancements after acceptance, such as the addition of a cover page and metadata, and formatting for readability, but it is not yet the definitive version of record. This version will undergo additional copyediting, typesetting and review before it is published in its final form, but we are providing this version to give early visibility of the article. Please note that, during the production process, errors may be discovered which could affect the content, and all legal disclaimers that apply to the journal pertain.

© 2023 Published by Elsevier B.V.

Challenges in studying water fluxes within the soil-plant-atmosphere continuum: A tracer-based perspective on pathways to progress

Natalie Orlowski¹, Michael Rinderer^{1,2*}, Maren Dubbert^{3*}, Natalie Ceperley⁴, Markus Hrachowitz⁵, Arthur Gessler^{6,7}, Youri Rothfuss^{8,9}, Matthias Sprenger¹⁰, Ingo Heidbüchel^{11,12}, Angelika Kübert¹³, Matthias Beyer¹⁴, Giulia Zuecco¹⁵, Colin McCarter¹⁶

¹ Hydrology, Faculty of Environment and Natural Resources, University of Freiburg, ¹ reiburg im Breisgau, Germany ² Geo7 AG, Bern, Switzerland

³ Isotope Biogeochemistry and Gasfluxes, ZALF, Müncheberg, Germany

⁴ Institute of Geography, University Bern, Switzerland

⁵ Department of Water Management, Faculty of Civil Engineering and G osci, nces, Delft University of Technology, Stevinweg 1, 2628CN Delft, Netherlands

⁶ Forest Dynamics, Swiss Federal Research Institute WSL, Birmensdorf, ^c-vitz, rland

⁷ Institute of Terrestrial Ecosystems, ETH Zurich, Zurich, Switzerland

⁸ Institute of Bio- and Geosciences, Agrosphere (IBG-3), Forschungszer tru. 1 Jülich GmbH, Jülich, Germany

⁹ Terra Teaching and Research Centre, University of Liège, Gemb'oux,

¹⁰ Earth and Environmental Sciences at the Lawrence Berkeley N. ⁺ on I Laboratory, Berkeley USA

¹¹ Hydrological Modelling, University of Bayreuth, Bayre¹¹h, Cermany

¹² Hydrogeology, Helmholtz Centre for Environmental 'ese' rch - UFZ, Leipzig, Germany

¹³ Institute for Atmospheric and Earth System Research (AR), University of Helsinki, Helsinki, Finland

¹⁴ Institute for Geoecology, Technische Universität Braunschweig, Braunschweig, Germany

¹⁵ Department of Land, Environment, Agriculture and Forestry, University of Padova, Legnaro, Italy

¹⁶ Department of Geography & Department of B old g. and Chemistry, Nipissing University, North Bay, Ontario, Canada

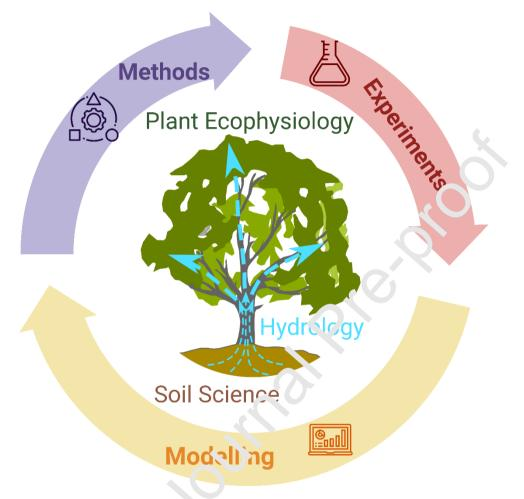
Correspondence to: natalie.orlowski@hydro'ogy um-freiburg.de

*shared co-authorship

Highlights

- There is substantial overlap in experimental approaches, methodologies and models across hydrology, plant ecophysiology and soil science
- Comprehensive investigation of water fluxes in the soil-plant-atmosphere continuum through interdisciplinary research is needed
- Water stable isotopes are an ideal tool to connect the disciplines
- Ideas for new interdisciplinary collaborations are provided to address climate-induced changes in water fluxes through ecosystems

Graphical abstract



Tracing water fluxes through the son plant-atmosphere continuum (SPAC) by combining methods, experiments and modelling in an interdisciplinary framework.

Abstract. Tracing and quantifying water fluxes in the hydrological cycle is crucial for understanding the current state of ecohydrological systems and their vulnerability to environmental change. Especially the interface between ecosystems and the atmosphere that is strongly mediated by plants is important to meaningfully describe ecohydrological system functioning. Many of the dynamic interactions generated by water fluxes between soil, plant and the atmosphere are not well understood, which is partly due to a lack of interdisciplinary research. This opinion paper reflects the outcome of a discussion among hydrologists, plant ecophysiologists and soil scientists on open questions and new opp viunities for collaborative research on the topic "water fluxes in the soil-plant-atmosphere continuum" especially focusing on environmental and artificial tracers. We emphasize the need for a multi-scale experimental approach, where a hypothes s is tested at multiple spatial scales and under diverse environmental conditions to better describe the small-state processes (i.e., causes) that lead to large-scale patterns of ecosystem functioning (i.e., consequences). Novel in-sit, h, h-frequency measurement techniques offer the opportunity to sample data at a high spatial and temporal resolution needed to understand the underlying processes. We advocate for a combination of long-term natural ybu dance measurements and event-based approaches. Multiple environmental and artificial tracers, such as stable 1, ptopes, and a suite of experimental and analytical approaches should be combined to complement information gained by d'aft ent methods. Virtual experiments using process-based models should be used to inform sampling campaigns an¹ field experiments, e.g., to improve experimental designs and to simulate experimental outcomes. On the other h, nd, experimental data are a pre-requisite to improve our currently incomplete models. Interdisciplinary collabo atio, will help to overcome research gaps that overlap across different earth system science fields and help to generate a more holistic view of water fluxes between soil, plant and atmosphere in diverse ecosystems.

Keywords: hydrology, plant ecophysiology, soil science, isotope tracers, interdisciplinary perspectives, water fluxes, ecosystem research

1 Introduction

The study of water fluxes between soil, plant and atmosphere is critical for understanding terrestrial ecosystem functioning and its development in a changing climate. Under terrestrial ecosystem, we consider the composition of and interaction between organisms (here limited to plants) in a specific terrestrial landscape characterized by its soil, geology, topography, climatic setting etc. Plants play a pivotal role in the hydrological cycle by mediating and influencing most terrestrial water fluxes, including canopy throughfall, stemflow, soil infiltration, subsurface flow e.a. 'he amount of groundwater recharge. Plants globally account for 50-90 % of terrestrial evapotranspiration (ET) (Coex'ers-Gerrits et al., 2014; Jasechko et al., 2013; Wei et al., 2017). As the climate changes, the water and carbon fluxes orgether with the associated energy fluxes (i.e., latent heat flux) are likewise undergoing significant changes. We expect thin hydroclimatic conditions to lead to spatial and temporal changes in precipitation regimes, soil moisture visicil ution and vapor pressure deficits in the atmosphere (IPCC, 2022). These changes will not only affect the long tern, average climatic conditions but also their variability and extremes (e.g., severity and frequency of droughts) (IPCC, 2022). Water fluxes in soils and plants in many parts of the world will be affected by more frequent and more extinded drought conditions leading to reduced transpiration rates and dependency on deeper seated groundwater viscuimes. Ecohydrological fluxes occur via many interconnected pathways that different disciplines, such as plant ecosh silogy, soil science and hydrology, have been studying at different spatiotemporal scales and each with the're vir disciplinary focus, methods and approaches.

The driving motivations for in estigating water fluxes in the soil-plant-atmosphere continuum (SPAC) are to better understand how ecosystems respond to changes in water, nutrient, energy supply and to identify species-specific adaptation strategies and resilience capacity. We want to better understand the role of vegetation and soil in runoff generation processes and modulation of water and carbon fluxes in the critical zone. We seek to identify the water storage "pools" from which plants draw water and nutrients, how these pools are depleted or replenished and what ecological strategies plants develop to persevere despite obstacles. We are interested in the detailed processes at the small scale but also on how small-scale interactions manifest in larger scale patterns such as runoff response, species composition or soil development. The final

goal is to discern the organizing principles and the key drivers of catchment and ecosystem functioning, which lay the foundation for modelling and thus prediction of natural systems to change; a prediction with for-reaching implications for all dimension of life on our planet including human societal well-being. This change eventually is of high societal relevance as it determines human living conditions and wellbeing.

Tracers, such as water stable isotopes (²H, ¹⁸O and ¹⁷O), that are the focus of this article, have shown to be powerful tools to characterize and quantify ecohydrological fluxes. Ecohydrology as defined by Nuttle (2^{02}) studies the interactions between biotic and abiotic processes on various water cycle components as well as the dist ibution, structure, and function of ecosystems.

In hydrology, water stable isotopes have been used extensively to partition runoff into event- and pre-event water (e.g., review by Klaus and McDonnell (2013)) and precipitation fate in o discharge and ET (Kirchner and Allen, 2020) or to estimate residence- and transit times of hydrological status from lysimeter- to catchment-scales (Benettin et al., 2022; Hrachowitz et al., 2021; Małoszewski and Zuber, 1982; M. Guire and McDonnell, 2006; Sprenger et al., 2019). Water stable isotopes together with biogeochemical tracers (e.g. m. or ions, dissolved organic carbon) have also been used to quantify hydrochemical parameters of soils using bre Ku rough curve experiments at the scale of soil cores to field plots (Benettin et al., 2019; Koeniger et al., 2010; Liu et al., 201/; McCarter et al., 2019; Queloz et al., 2015). A wide range of studies used water isotopes to describe detailed in."It ation and flow mechanisms at small scales under natural conditions or in fully controlled labelling experimen. (L. ... ettin et al., 2021; Mennekes et al., 2021; Rinderer et al., 2021). Other studies identified runoff generation processes at larger, i.e., at catchment- and river basin-scales (e.g., Seibert et al., 2003; Fenicia et al., 2008; Hrachowitz et al., 2013; Birkel et al., 2010, 2011; Knighton et al., 2019; Soulsby et al., 2015), taking advantage of the source-specific isotopic composition of different water fluxes. In soil science, deuterated water (enriched in ²H) applications have been used to quantify the hydrochemical parameters (such as dispersivity or anion exclusion) of complex organic media (McCarter et al., 2019), to trace soil water movement in the unsaturated zone (Koeniger et al., 2016), macropore flow and water flow processes in laboratory column experiments (Rothfuss et al., 2015) and at the field scale (Koeniger et al., 2010), while tritium has been used to understand the impacts of drainage on wetlands (Knigh et al., 1972; Zimmermann et al.,

1966). Examples of ecosystem physiological research encompass water isotope tracer applications for identifying plant mediated water fluxes as well as plant water sources; and a review by Rothfuss and Javaux (2017)). Moreover, the evaporative enrichment of leaf water and the assimilates formed within it have been used to assess stomatal responses of plants to changes in water availability (Dubbert et al., 2017; Ferrio et al., 2009; Keitel et al., 2003), as well as on leaf hydraulic functioning (e.g., Hommel et al., 2014; Ferrio et al., 2012). Plants control via their stomata transpiration actively and are thus "the living part" of the water cycle (Wang-Erlandsson et al., 2022). E recially under reduced water supply, plants may also actively change the hydraulic properties of the cells which are pat of he plant water pathway. In roots as well as in leaves, changes in the activity and expression of aquaporins which 'acily ate transmembrane transport have been observed (Javot et al., 2003; Kaldenhoff et al., 2008; Sakurai-Ishikaw, et al., 2011; Wong et al., 2022) and might be an additional factor in controlling water uptake by roots on the one hand and water loss in leaves on the other. Species interaction by below- and above-ground niche complementarity ind by facilitation (e.g., hydraulic lift and redistribution; Hafner et al. (2021); Cardon et al. (2013)) can affect us water pool that is available for the vegetation and thus also affect whole ecosystem regulation of transpiration and - on the larger scale - catchment water storage and runoff. Knowledge on such vegetation related regulation mechanisms ch., can strongly affect water fluxes need to be included into an interdisciplinary view. Finally, it should "ou "ou unnoticed that sampling of tree rings and subsequent isotopic analysis of, e.g., ²H in the cellulose is a powerful and long-term tracer of the interaction between plants and the water cycle to assess, e.g., drought impacts (Libby et ϵ_{1} , 1>76), drought occurrence (Büntgen et al., 2021), and stomatal conductance throughout the life of a tree (Scheidegger et 1., 2000), as well as identify past soil water sources assessed by trees (Brinkmann et al., 2019; Marshall and Monserud, 2006).

Despite methodological progress, further development in experimental design and improvement in modelling, a comprehensive description of water fluxes in the SPAC is still missing. A reason for the status quo is the fact that the potential of interdisciplinary research activities has not as efficiently been used as it could (Mazzocchi, 2019). But different research disciplines frequently have different perspectives and spatio-temporal scales of investigation, which may partly be due to differences in their historic roots (Breshears, 2005; Bruin and Morgan, 2019). Different disciplines also often focus on

one specific aspect that is relevant to their field such as quantifying a specific component of the water cycle but not further exploring the relevance of their finding for e.g., the C- and N-cycle that are linked to it, as illustrated in the first panel of Figure 1. As a consequence, significant knowledge gaps remain that cannot be answered with research initiatives isolated in individual disciplines (Bhaskar et al., 2017; Ridde et al., 2019). The current status is particularly unfortunate as all disciplines use methods, experimental approaches and models that would complement each other when brought together in a coordinated research effort (Cocozza and Penna, 2022). Interdisciplinary approaches 'llow us to study the same element or process from different points of view (i.e., "triangulation", Nightingale (2009) and analyze more systematically the interrelated and interacting physical and ecophysiological processes in the barrock, in the soil, in plants, and above the canopy from a holistic perspective (Cocozza and Penna, 2022). Combine combine combines' research strategies (e.g., from ecosystem ecology, plant ecophysiology, soil science and '.ydrclogy) can help to gain a better mechanistic understanding of fundamental processes in ecosystems, as illus rac d i a the second and third panels of Figure 1.

We call for a process that moves us from intradisc. plinery or multidisciplinary research where researchers only work together with colleagues from their field (as in the Lest panel of Figure 1, today no longer a dominant case) or from multiple fields i.e., at a shared field site or by sharing date or models, but draw their disciplinary conclusions, to creating an interdisciplinary dialogue that will start to cynthesize our approaches for an eventual transdisciplinary framework that is more relevant and drives the innovation of future methods, experiments, and models of our fields (final panel of **Error! Reference source not found.**). Foll wing Stember (1991), we define "intradisciplinary" as collaborations of researches within their disciplinary field, "1 ultidisciplinary" as a collaboration between researchers from different disciplines, each drawing on their disciplinary knowledge, "interdisciplinary" when the researchers integrate knowledge and methods from different disciplines, using a real synthesis of approaches and "transdisciplinary" when researches create a unity of intellectual frameworks beyond the disciplinary perspectives (e.g., optimality principle).

Several past studies and commentaries have called for interdisciplinary ecosystem research (most recently Cocozza and Penna (2022)) that can overcome the "insular focus" of specific disciplines (Bruin and Morgan, 2019). However, in our opinion only a few cases exist today where the idea of interdisciplinary collaboration has been a fundamental component of

all stages of a project beginning by formulating research questions, designing an experimental concept, obtaining, analyzing and interpreting data and drawing conclusions (e.g., Lang et al. (2021); Werner et al. (2021)). In Chapter 3 we will describe one of these research initiatives in more detail.

This paper summarizes the discussion during and after the workshop on "Water and nutrient fluxes in ecosystems under a changing climate - a tracer-based perspective" on the 12th and 13th of October 2021 organized by N. Orlowski, M. Rinderer, J. Krueger and M. Dubbert. The workshop was designed to bring together scientists *f*_com hydrology, plant ecophysiology and soil science to facilitate an interdisciplinary discussion to reach a more holistic view on water fluxes through the SPAC. In this context we discuss new methodological perspectives, ideas on *in* ordisciplinary experimental approaches and challenges in modelling with a focus on water stable isotopes. The aim or the SPAC (also see Figure 2).

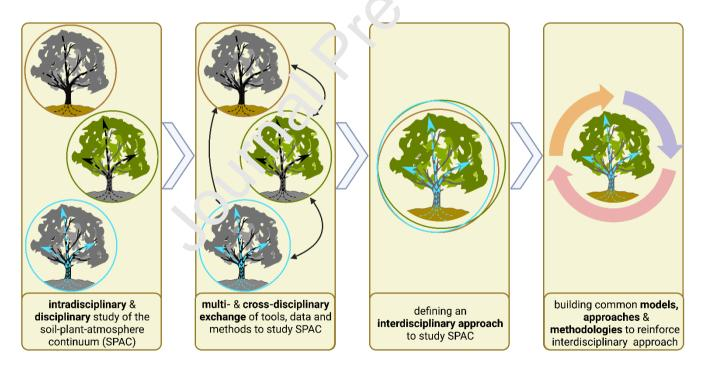


Figure 1. To improve research on the water fluxes in the SPAC (represented with the tree icon with fluxes and soil), we need to move from intradisciplinary and disciplinary studies (left panel) of soil (brown accented icon), plant ecophysiology (green accented icon) and hydrology (cyan accented icon) to exchange of tools, data and methods between disciplines (center left panel, represented as black double edged arrows) to defining an interdisciplinary approach (center right panel, represented as tree icon with all color highlights and all

disciplinary rings) to building common models, approaches and methodologies (represented as grey arrows) to reinforce and accelerate that interdisciplinary approach (right panel, represented as tree icon surrounded by arrows). The panels are connected with simple arrows indicating our recommended shift from one way of practicing to the next.

2 New methodological perspectives

The availability and improvement of a number of technologies, such as field-deployable water stable isotope analyzers (Berman et al., 2009; Lee et al., 2005), approaches for direct measurement of water isotope fluxes between the surface and the atmosphere (Wahl et al., 2021), new isotope-based ET quantification approaches (Rothfuss et al., 2021) and high-resolution remote sensing technologies for monitoring vegetation water status (Al-Ali et al., 2020; Fedu.; 2021), have significantly improved our ability to unterlate and model data across scales (Asbjornsen et al., 2011).

Water stable isotopes are a powerful tool for facuit ting and

Highlights:

- In-situ isotope measurements allow for high resolution areasesment of plant source water dynamics, or nstraining plant ecophysiological processes, partitioning water fluxes on the cosystem scale, and integration of new emerging processes into models.
- Integration of remote sensing techniques to resolve 'upscaling' limitations.
- Through the combination of methods, approaches and knowledge from plant ecophysiology, soil science, atmospheric science and remote sensing with isotope ecohydrology, a highly complete and mechanism-based picture of water fluxes in ecosystems is in sight.

enhancing interdisciplinary research (Pent a e. al., 2018) and have become a widely used tool to trace water fluxes and stores, as well as to study ecosystem processes in soil, groundwater, streams, plants, and the atmosphere. Information from such studies can be used to constrain process-based models (e.g., Kuppel et al., 2020) and help to inform about the source and age of water in storage and in flux (Sprenger et al., 2019). In ecohydrological research, the water stable isotopic composition of soils and plants has in the past commonly been measured after destructive sampling and subsequent water extraction (e.g., via cryogenic vacuum extraction (CVE) (Orlowski et al., 2013)). Destructive water extraction methods from soils and plants fall short of producing consistent water isotopic compositions because soil parameters (e.g., organic matter content) and co-extracted organic contaminants (e.g., methanol and ethanol) can influence isotopic composition (Araguás-Araguás et al., 1995; Gaj et al., 2017a; Gaj et al., 2017b; Millar et al., 2018; Orlowski et al., 2018, 2016a, 2016b; Walker et al., 1994). Additionally, the destructive sampling in itself eliminates the possibility for true repeated measurements of the

same sample and location, severely reducing the spatio-temporal resolution of isotope data and subsequently limiting ecohydrological process understanding (Kübert et al., 2020; Mennekes et al., 2021). Moreover, water extraction in the laboratory is time-consuming and labor-intensive (Kübert et al., 2020; Orlowski et al., 2016b). In-situ measurement techniques are increasingly used to avoid these compounding problems within the ecohydrological community (Gaj et al., 2016; Kübert et al., 2022; Marshall et al., 2020; Oerter et al., 2017; Rothfuss et al., 2013; Volkmann et al., 2016b; Volkmann and Weiler, 2014). These in-situ water stable isotope methods now allow measurements at finer spatial $(10^{0}-10^{1} \text{ cm scale})$. (Deseano Diaz et al., 2022a; Volkmann et al., 2016b; Volkmann and Weiler, 2014) and 1 gher temporal resolution (daily to sub daily scale e.g., Mennekes et al., 2021; Kübert et al., 2020; Piavda et al., 2017; Volkmann et al., 2016b) for relatively low monitoring costs with high accuracy (Volkmann and Weiler, 2014). Depart al. (2020) provided a broad review of insitu measuring methods for water stable isotopes. Studies applying env. on. ental tracer methods are now tackling complex interactions between soil, plant ecophysiological and hydrological arc esses. As such, methodological advances and modifications are evolving rapidly and impact process, nde standing and interpretation significantly (Mennekes et al., 2021). These methods have a high potential to unray 1 temporally dynamic processes occurring in the SPAC, such as fluctuations of water storage in and travel time tl rc ug, plants. This further opens opportunities to study feedback processes with higher detail than previously possible (e_{γ} , hydraulic redistribution and preferential flow in soils, plant water uptake responses to wet and dry cycles). Throug, the co-investigation of other non-isotopic soil (e.g., soil water content, soil matric potential, soil temperature), plant (e.g. sap flow, tree water deficit) and atmospheric (e.g., air temperature and vapour pressure deficit) variables at high emporal resolution, ecosystem dynamics, short- as well as long-term interactions between ecosystem compartments will eventually become decipherable (e.g., Gessler et al., 2022).

Current methodological issues

A thorough comparison of methods has begun, particularly between in-situ (e.g., borehole or soil/xylem water isotope probe methods; e.g., Marshall et al. (2020); Volkmann et al. (2016b); Volkmann and Weiler (2014)) and widely used lab-based methods such as CVE or the water-vapor equilibration technique by Wassenaar et al. (2008) (see Gessler et al., 2022; Kübert et al., 2020; Mennekes et al., 2021; Kühnhammer et al., 2021), but careful comparison among these new in-situ methods to

measure soil and plant water isotopic compositions has still not been done. Despite the challenges posed by the diversity of these methods, we argue that community attempts must be pursued, beginning by unifying protocols for single methods (e.g., the most commonly used CVE, see suggestions by Orlowski et al. (2018) and Millar et al. (2022)). Furthermore, solutions to overcome effects of co-extracted/-equilibrated organic compounds on isotope ratio infrared spectroscopy measurements (see e.g., West et al. (2010); Chang et al. (2016); West et al. (2011); Brand et al. (2009); Hendry et al. (2011)) are still lacking for a wider range of applications (i.e., for vapor equilibration-based techniques inclu.¹¹.ng in-situ methods) and no unified protocol exists (Millar et al., 2022). So far, post-processing functions must be developed for each individual isotope analyzer (Barbeta et al., 2019). Finding solutions to the above-mentioned issues 'ind esearch questions would improve the comparability of studies' results and widen the range of applications.

Thus far, in-situ methods have only been applied to determine the trater isotopic composition of soils and a limited range of tree species in mainly temperate (forest) ecosystems. There the sum several open research questions with regard to in-situ water isotope measurements in soils and plants:

1. Do gas-permeable membranes used for in-sit. 'so, pe probes cause isotopic effects and how do those compare with isotopic effects due to mixing and diffusion f to cause in soils and plants?

2. How spatially (and temporally) represent tive are in-situ isotope measurements and how do they compare with those of destructive methods?

3. How long (months to years?) an we conduct in-situ tree xylem water isotope measurements (e.g., with respect to tree wound reactions)?

Furthermore, the following issues regarding both in-situ and laboratory-based isotope methods remain:

4. Is the vegetation's internal water storage fully mixed (at any time) or which plant internal water pools are we sampling (e.g., influence of stem water storage or bark evaporation)?

5. How do we address the spatial variation in xylem water transport velocities in trees? How do we represent it in isotopebased root water uptake and transport models?

6. How are different tree physiologies affecting in-situ isotope measurements (e.g., ring porous vs. diffuse porous tree species)?

7. Do we sample all relevant sources and at representative locations with our sampling designs/strategies?

8. To what extent do fractionation in the plant xylem and during water uptake b⁺ the plant, sampling procedures and the subsequent choice of analytical methods (in-situ vs. laboratory-based) influence the obtained isotopic composition?

While most sampling techniques have been designed for woody species many difficulties related to sampling different parts of the xylem (Barbeta et al., 2022) still exist. The chosen sampling tec'.niqu. for xylem water considerably affects the xylem water isotopic composition and consequently water transport very viries derived from isotope-based plant water uptake and transport models (Seeger and Weiler, 2023). Also, sa. 'ol' g from non-woody species (e.g., grasses) remains challenging. Volkmann et al. (2016b) for example applied a closed chamber technique to assess the isotopic composition of grass' transpiration that should be equivalent to the wave taken up when isotopic steady state is assumed. However, isotopic nonsteady state conditions were encountered the limited measurements in the morning and evening. Indeed, the prevalence of isotopic non-steady state during most part of the day (Dubbert et al., 2017, 2014; Kübert et al., 2022) has been a hindrance to utilize chamber measurement; coupled to laser spectrometers in the field to infer xylem isotopic composition in high temporal resolution (Deseano 1 iaz et al., 2022a; Kühnhammer et al., 2020). Nevertheless, a recent study clearly demonstrated that integrated to daily resolution, in-situ chamber measurements of transpiration are very well suited to reflect steady state and hence dynamics in the xylem isotopic composition of both woody and non-woody species (Kübert et al., 2022). Concerning the potential fractionation between soil and xylem water that mainly concerns the hydrogen isotopologues, new approaches to quantify potential isotopic offsets have been applied. Only recently, Barbeta et al. (2019) and Li et al. (2021) used the concept of the line-conditioned excess to examine the $\delta^2 H$ offsets between xylem samples and their corresponding soil water lines in the ²H-¹⁸O space.

Future directions

Future studies need to consider interactions between individual plants (e.g., Hafner et al., 2021) and ecosystem heterogeneity (e.g., spatial variation, plants interactions with mycorrhizae) (see suggestions by Beyer et al. (2020)). Moreover, the impacts of plant species diversity on water uptake dynamics in ecosystems need to be addressed (e.g., Guderle et al., 2018). Applications that encompass a range of different plant species (including non-woody species), ecosystems, functional diversity levels with different vessel and wood anatomies leading to different hydrachic traits and applications of in-situ measurements over longer time periods (> months to years) are needed to e.g., base is species ecohydrological niche or complementarity (e.g., Fresne et al., 2023) and to assess feedback mechanis in from individual plants to ecosystems. Figure 2 highlights future research directions and shows interdisciplinary petientia in conducting experiments, applying methods and models.

Isotope labelling

Currently, isotope labelling techniques are applied in many ecosystem studies to quantify and describe water fluxes and mixing processes, their related travel and resider cella mes, as well as water ages (Sprenger et al., 2019). Most often, labelling with deuterated water is conducted since it is not radioactive nor toxic during both labelling and measurement (Becker and Coplen, 2001) and more affordable that ¹⁶C or ¹⁷O labelling. The deuterium tracer provides a distinct label, which enables the estimation of ecosystem restors and transit times of water in the subsurface flow pathways and during plant water uptake (Kübert et al., 2020; Küh hammer et al., 2022; Marshall et al., 2020; Mennekes et al., 2021) more precisely (e.g., in terms of the differentiation of isotopically similar water sources) than with the natural variation of water stable isotopes (Penna et al., 2018). However, analyzing variations of natural abundances of source water (depending on the origin and time) allow to continuously track temporal (e.g., winter vs. summer precipitation, Allen et al. (2019)) or spatial origins of water (Brinkmann et al., 2018; Gessler et al., 2022) over long times but often to the cost of a lower temporal resolution. Combining the advantages of long-term natural abundance measurements with labelling approaches can help to disentangle water fluxes through the soil-plant-compartments. Such combined approaches could especially be valuable when studying extremes such

as vegetation's drought response and recovery (Gessler et al., 2022; Werner et al., 2021), a key question that crosses disciplines and requires exchange between disciplines (Figure 1, panels 2 and 3).

However, main open questions are what the best label strategy is for the soil-plant compartments (from profile to ecosystem scales) and which tracer applications are best to be used or be combined. We suggest carefully determining the necessary label amount (see spreadsheet to calculate mixing of isotope labels: https://web.gps.caltech.edu/~als/resources/), best timing (dependent on fractionation and/or decay processes) and soil depth/area of application, beforehand. This could be done via hydrological model simulations e.g., via Hydrus-1D (Zhou et al., 2021), Soil Water Isotope Simulator (Sprenger et al., 2018), LWFBrook90.jl (Schmidt-Walter et al., 2020) or SiSPAT-Isotope fee plant, (Rothfuss et al., 2012) if the necessary input data is already available for the respective research site/experiment. Ideally, the deuterated or ¹⁸O-modified tracer application onto the soil should lead to a significant change in water isotope composition in comparison to natural abundance concentration but not to a significant change in so. water content at the point of labelling (unless it is part of the respective research question/s) or exceed analytical not as that induce a sustained analytical memory effect. In most experimental setups the goal is to set the prerequisite isotopic conditions for the partitioning among plant water sources (i.e., by setting of an informative soil water isotopic profile) without affecting the plant from a physiological standpoint. This is best achieved by using the natural capillary to ces to distribute the tracer and by avoiding tracer spreading via preferential flow paths. The cheaper ²H tracer cc ¹d b, applied in combination with the more expensive ¹⁸O tracer at specific locations (e.g., soil depths, height in the tree true k) to disentangle dynamics of water uptake and water distribution, mixing and storage within trees. However, in the ∞^2 , the δ^{2} and δ^{18} oprofiles should be decorrelated to add interpretation power: soil water isotopic data should not fall onto one evaporation line but rather onto an evaporation surface in a dual isotope plot (δ^{18} O vs. δ^2 H). Measurements of soil water content and matric potential are recommended simultaneously with isotopic monitoring to follow the applied label in terms of soil water status changes (ideally via multiple soil profile measurements). The combined use of isotopically labelled water (²H and ¹⁸O) and nutrient isotopes (i.e., ¹⁵N or ¹³C) provides an opportunity to increase understanding of coupled ecosystem fluxes, a goal that is at the intersection of multiple disciplines (Werner et al., 2021).

Applying interdisciplinary methods

Future research should combine comprehensive monitoring of multi-source information through a variety of different monitoring techniques (Xia et al., 2021), as illustrated in Figure 2. For instance, isotope studies dealing with plant response to drought and soil-plant interactions could utilize plant-specific parameters and traits like fine root distribution, leaf area index (LAI), sap flow (transpiration rates), stem water storage, leaf water potential, leaf temperature, and leaf solar radiation (see e.g., Nehemy et al. (2021)). In addition, for trees, point dendrometer measure...ents allow high-temporal resolution information on growth and tree water deficit (Zweifel et al., 2021). It is known that 'be rate presence of roots in a given soil depth is not a good indicator for actual water uptake (Volkmann et al., 20.6a). Specific root traits such as root hydraulic conductance or aquaporin abundance and their dependence on charges in soil water availability might help to better understand the impact of roots system acclimation on the water uprimies potential.

There is also significant cross-scale potential for complete tine field-based measurements with remote sensing approaches. For instance, the use of vegetation and stress indices such as the NDVI (Normalized Difference Vegetation Index), EVI (Enhanced Vegetation Index) or LMA (leaf dry many processing approaches). According to Lambers and Poorter (1992), the LMA is a crucial characteristic of plant growth and an increasing approaches. The EVI is a proxy for canopy photosynthetic capacity and gross primary production. (Plaete et al., 2006; Hunt et al., 2013). It is derived from multispectral imagery and has become common in plant beat", assessments (Baluja et al., 2012; Leinonen and Jones, 2004). It can be obtained in different resolutions (down to <1cm) and on different spatial scales depending on the platform and sensors used (e.g., satellite-, airplane- or unmanned aerial vehicles (UAV)-based). Apart from plant water stress and health detection, certain vegetation indices can be used for an estimation of model input parameters. For instance, the normalized difference red-edge index (Xie et al., 2018) can be applied to derive LAI (Gong et al., 2021). The photochemical reflectance vegetation index (Gamon et al., 1992) can be used to infer relative leaf water content (Sun et al., 2014) and CO₂ uptake (Peñuelas et al., 2011). Of particular interest are methods to quantify important, and otherwise laborious-to-measure parameters such as stomatal conductance (Ellsäßer et al., 2020; Leinonen et al., 2006), sap flux (Ellsäßer et al., 2020) and transpiration

(Marzahn et al., 2020). These approaches use UAV-borne thermal-infrared information (i.e., leaf and surface temperatures) on different scales and resolutions and offer great potential for obtaining a greater spatial coverage than point measurements. Ellsäßer et al. (2021) further showed that drone-based thermography together with energy balance modeling is a reliable method for ET studies and can provide additional information for spatially explicit research. Potential benefits of implementing these methods include the ability to capture heterogeneity across stands/sites and even single trees (sun- vs. shade-exposed leaves). The information can further be used to be tested against or compared with single-tree measurements and, in a next step, used for upscaling the measured parameters. This is a difficult and yet unsolved task. However, using satellite- and UAV-borne imagery for tree species segmentation (e.g., to iden ify the canopy shape of particular trees) and classification seems a promising way forward in this concern (Brandt et el., 2020; Oldeland et al., 2017; Onishi and Ise, 2021). Testing, improving and applying these methods would be invaluable for obtaining results which are representative for larger areas (forest, catchment) rather than a small number of recoor a single species. However, often ground data is necessary to test, evaluate and calibrate image data (ground truthing), such as required absolute leaf temperatures, and thus make sensor calibration challenging (Ludovisi et al., 2017). Even without extensive calibration, remote sensing data can still help to obtain a "bigger picture" (e.g., is the stude of the species relevant for the overall ecosystem functioning?).

When investigating canopy-atmosphere c cha. ge processes, parameters including air temperature, rainfall, and net radiation along with the isotopic compositio. of ylem, leaf and atmospheric water can provide further insights. A systematic comparison between the isotopic compositions of xylem water (measured either destructively or non-destructively) and of plant transpired water vapor *(e.g., measured in gas-exchange chambers)* would allow for identification of isotopic transient/non-equilibrium conditions or of isotopic storage processes in plant tissues (Cernusak et al., 2016). Isotopic measurements in water vapor have been used to separate transpiration and evaporation in the overall ET flux (e.g., Wang and Yakir, 2000), using a wide range of methods – destructive sampling of soil and plant material, non-destructive collection of water vapor within (e.g., with gas-exchange chambers (Dubbert et al., 2013)) and above the canopy (e.g., with micrometeorological masts (Good et al., 2014)) and models – from simple linear regression relationships to process-based models (e.g., Craig and Gordon, 1965). However, the outcome, i.e., transpiration to ET ratio values, is generally limited with

respect to the spatial scale (up to the plot~ 100 m²) (Rothfuss et al., 2021). The widely used eddy covariance technique, applied by Griffis et al. (2010) (see also Braden-Behrens et al. (2019)), may fill the gap by providing continuous and field-scale (up to several ha) isotopic ET time series. This provides ground for a field-scale partitioning of ET into and to its two component fluxes. Moreover, uptake of water vapor by leaves might be important for a partial rehydration of the canopy (e.g., during fog events) independent from root water uptake (RWU) (Limm et al., 2009). Application of ¹⁸O or ²H labelled water allows us to quantify the importance of such uptake and provides a link to assim.¹ tion (Lehmann et al., 2020).

Untapped opportunities exist to study soil water movement and mixing proce. ses in the field, such as soil property measurements like the analysis of the soil organic carbon content or soil mic ob. 1 ctivities. Mycorrhizal fungi, for instance, have been shown to potentially affect water and nutrient transport (Alle), 20 7; Kattge, 2022; Weigelt et al., 2021), increase the drought resistance of plants (Burke, 2006) and potentially short the isotopic composition of plant water (Poca et al., 2019). These aspects provide excellent opportunities for interacciplinary approaches. Incorporating soil electrical conductivity (or other chemical measures) covering the valuation and horizontal heterogeneity of the subsurface, or subsurface resistivity variation (by repeated geophysical surveys, using electrical resistivity tomography (ERT) can further help to find influencing parameters on soil water movement p tterns. This can provide a broader overview of the soil physico-chemical conditions at the respective research site, hus noving understanding of the water-soil interface from Figure 1, panel 2 to 3. Furthermore, investigating soil wate, movement, as well as determining how precipitation reaches the soil as stemflow or throughfall can be important, when studying subsurface processes and runoff generation mechanisms in forested areas. Recently, there has been a ran wed interest towards the determination of stemflow infiltration area by using direct observations, which are generally rare (e.g., Carlyle-Moses et al., 2020; Llorens et al., 2022; Van Stan and Allen, 2020). Direct observations of stemflow infiltration area are usually made by the application of dye tracers, which have been proven to be useful for testing the double-funneling hypothesis (Gonzalez-Ollauri et al., 2020; Spencer and van Meerveld, 2016). However, dye tracer experiments generally require extensive excavation, and therefore, are destructive and non-repeatable. An alternative to such destructive methods is represented by geophysical methods, such as ERT which has been used successfully for the assessment of the temporal dynamics and spatial distribution of soil moisture and the routing of

stemflow (e.g., Dick et al., 2018; Guo et al., 2020). Recently, Zuo et al. (2021) combined ERT with a dye experiment to show the role of roots on infiltration processes and soil water distribution. These recent studies based on ERT suggest that future experiments, aiming at the investigation of stemflow infiltration area on soil water movement processes, could rely on time-lapse ERT surveys used to trace the infiltration of salt water applied as simulated stemflow. The variation in soil resistivity quantified for different time steps can provide a direct observation of infiltration rate, area and volume, as well as information on the hydraulic behavior of soil layers and subsurface frozen layer, (e.g., Pavoni et al., 2022). Such experiments could provide valuable data for developing new models reproducing subsurface flow generation or simulating stemflow and infiltration at the tree, as well as the plot scale and are a clear example of how synergized interdisciplinary methods would drive process understanding as illustrated in Figure 1 ($p_{f,let}$ 1).

3 An interdisciplinary view on experimer al

approaches

New progress in observation techniques and an ability of an methods alone do not necessarily lead to scientific, dvancement per se. The experimental approach and the desig, or how we apply these new tracing techniques and a talyu cal methods significantly determines the success of answering open questions, emphasizing the importance of moving into an interdisciplinary

Highlights:

- Cross-scale experimental designs enable investigating relationships, feedback processes, and the impact of ecosystem variability.
- Hypotheses are preferably tested at multiple scales using interdisciplinary methods.
- Sampling frequency is a function of specific research questions, processes of interest, and applied tracers and should be correspondingly adapted.

framework surrounded by synergetic methods (Figure 1 panel 4). In the following we sketch a few ideas on multidisciplinary experimental approaches in research on water fluxes through the SPAC.

From small-scale to large-scale experimental approaches

Cross-scale experimental design has been identified as a crucial element for future research initiatives. We need both, smallscale experiments in the laboratory or field (e.g., soil column or lysimeter) as well as intermediate scale (e.g., mesocosm, climate chamber or greenhouse) experiments to improve our mechanistic understanding and large-scale experiments (e.g., hillslope- and watershed experiments) to study interactions, feedback mechanisms and the influence of heterogeneity. Laboratory experiments can be used to test and validate the experimental design burner the main study begins, e.g., by testing a new method or sampling technique in the laboratory or greenhouse be ore neir application in the field. These laboratory experiments could further help to simplify processes, limit boundary conditions (e.g., in terms of lateral water flow) and study isolated processes. Yet, the outcome of laboratory ex erim nts might then be difficult to translate to field conditions. Greenhouse experiments may neglect the effect of finance competition and emergent properties that are relevant in understanding processes under complex natural onquions. Small-scale experiments in the laboratory might therefore lead to a limited insight in terms of natural ecosystem functioning. A scale of intermediate complexity might be offered by macro- or mesocosm experiments, where reference among plants and between plants and soil (micro)organisms can occur in intact soil but where environmenta conditions are strictly controlled. Some examples are the Montpellier Ecotron (Guderle et al., 2018; Milcu et al., 2016), the Biosphere 2 (Kim et al., 2022; Werner et al., 2021), the MODOEK (Didion- Gency et al., 2021) and SPAUC1 (Hanson et al., 2016). Even though long-term ecosystem legacy effects might not be fully captured and fluxes on two endifferent ecosystems cannot be simulated in such settings, ecosystem level mechanisms can be targeted by varying single biotic or abiotic drivers. Alternatively, hillslope or ecosystem scale experiments can provide a critical link between laboratory experiments and field conditions (Orlowski et al., 2019). However, they often do not cross multiple environmental boundaries, such as ecotones (defined as transition area between two biological communities (Palladino, 1974)), that may limit their applicability to derive universal (eco)system functioning. Large-scale experiments that study water or other solute fluxes within an entire watershed are rare because these are time-, cost- and labor intensive. Some examples encompass the Hubbard Brook Ecosystem Study (Campbell et al., 2021; Likens, 2013), studies from the H.J. Andrews Experimental Forest (Johnson et al., 2021), the Marcell Experimental Forest (Kolka et al.,

2011), the Alptal Experimental Watersheds (Meerveld et al., 2018; Stähli et al., 2021), the East River Watershed (Hubbard et al., 2018), the Weierbach Experimental Catchment (Hissler et al., 2021), the Wüstebach Experimental Catchment (Hrachowitz et al., 2021; Stockinger et al., 2017) or the IISD Experimental Lakes Area (Blanchfield et al., 2022; Harris et al., 2007; Hintelmann et al., 2002). Even if all these limitations could be overcome, large-scale experiments alone do not guarantee success (e.g., due to low tracer recovery, various processes that are not necessarily independent and might show unknown interactions that concurrently affect the target variables). Nevertheless, since the stream water at the catchment outlet provides an integrated signal of the processes taking place across the inve tigat d catchment, isotope mass balance analyses based on endmember splitting (Kirchner and Allen, 2020) can provide a new perspective into ET sources (e.g., snow vs. rain, (Sprenger et al., 2022)) on the catchment scale. Moving 101 va. 1, we need to build on the "lessons learned" from such large scale experiments. We think that ideally, a multi-scal approach should be employed in future experiments to leverage the strengths of small-scale, intermediate-scal, and large-scale experimental designs and minimize the weaknesses of each different experimental scale. The idea behind this multi-scale experimental approach is to test a hypothesis at multiple scales. By this, we mean to μ rform experiments with the same or with complementary approaches at the small and at the large scale to develop a mo. 2'101 stic picture of how small-scale processes result in large-scale patterns of ecosystem functioning (Lang et al., 2016, For instance, monitoring the change in isotopic composition of soil water in different depth of a soil profile during a atificial sprinkling experiment on a hillslope can inform about the small-scale infiltration and soil water flow and storage processes (Rinderer et al., 2021; Seeger and Weiler, 2021). The observed dynamic of the subsurface flow and tracer breakthrough at a trench on the bottom of the same experimental hillslope (hillslope scale) allows to learn how the small-scale processes lead to large scale functioning through complex process interactions on that hillslope. With such an approach, it is more likely that we identify the processes that are relevant for the patterns or functioning we observe at different scales.

Laboratory experiments can be used to test new hypotheses and answer specific questions. For instance, artificial soils can be used to test different water extraction methods for isotope analysis and the occurrence of isotopic fractionation during soil water transport and plant water uptake (Amin et al., 2021; Millar et al., 2018; Orlowski et al., 2016b). The processes can then

be further analyzed under more complex field conditions. Mesocosms or large-scale pot/lysimeter experiments provide a link between highly controlled laboratory experiments (e.g., climate chamber) and field studies (Deseano Diaz et al., 2022a; Marshall et al., 2020; Mennekes et al., 2021). They allow to study process interactions under semi-controlled conditions. This will lead to a more mechanistic understanding of the small-scale processes (causes) while considering the process interactions, feedbacks and heterogeneity (consequences) emerging at larger scales.

Similarly, recent progress in quantifying subsurface water volumes available and a cessible to vegetation has allowed increasingly robust aggregate estimates of root depths that characterize root systems at c.tchment-scales without the need for direct root depth observations of individual plants (Bouaziz et al., 2020; de Foe, Euser et al., 2016; Gao et al., 2014; Gentine et al., 2012; Kleidon, 2004; McCormick et al., 2021; Stocker et al., '023. This has opened opportunities towards more reliable process-based descriptions of catchment-scale soil-plant-corrosphere interactions together with their evolution over time as function of a changing climate and/or land cover (Banaziz et al., 2022; Nijzink et al., 2016). In combination with isotope data, there are first steps made towards describe. In now the changes in these interactions then affect the catchment-scale partitioning of water fluxes as well as the structure of transpiration and drainage transit times and soil water residence times (Hrachowitz et al., 2021).

Temporal and spatial resolution

Crucial aspects of a successful e.pe. mental design are the temporal duration and resolution of the investigation. Since we cannot measure "everything eve. where" all the time, we usually aim for measuring "only what is needed" (Brantley et al., 2017). Yet, what is needed will depend on the research question. A long-term monitoring over several years (e.g., Aubert et al. (2013)) at a coarse temporal resolution might be appropriate for capturing seasonal or annual variability or trends of change. In different settings when the short-term variability (e.g., the change in tracer concentration during an event or experiment) is of interest, an event-based experimental design (natural or controlled) or snapshot-sampling campaigns might be the best choice (e.g., Pinos et al., 2020). For research aiming at short-term rainfall-runoff investigations, continuous, high frequent monitoring might be a pre-requisite (e.g., von Freyberg et al. (2017)). Depending on the measuring or sampling

frequency, tracer data will either appear as noise that is hard to interpret or as pattern that is easier explained by a natural process. Therefore, the sampling frequency needs to be adapted to the process we study, the research question we try to answer and the tracer we apply (Rode et al., 2016; Torres et al., 2022). In this concern, in-situ isotope measuring systems in soils and tree xylem have substantially improved our ability to measure short-term ecosystem dynamics that with traditional soil or xylem core sampling would not have been as easy to capture. Partly the lack of high-frequency data has led to false assumptions and mis-conceptualizations of the underlying processes (e.g., for stream varier Chappell et al., 2017).

The spatial resolution of monitoring or the number of replicates in an experimental 'test' in are important in terms of yielding representative measurements. Challenges in terms of tracer application measuring and sampling methods have been discussed in Chapter 2. Some need to be kept in mind, when choosing an a propriate spatial resolution of an experimental design. In terms of tracing water fluxes across the SPAC, adverse streets of the labelling procedure due to horizontal and vertical spatial heterogeneity in soils and related differences in tracer abundance can lead to misinterpretation of data. For instance, spatial heterogeneity of applied label water nick translate into biased isotope measurement in the plant xylem water (Allen and Kirchner, 2022; Barbeta et al., 2022; Chen et al., 2020; Zhao et al., 2016). Injection of tracers into tree stems might influence the tracer distribution within the tree trunk (Treydte et al., 2021). On the other hand, depth-specific or spatial differences in the tracer composition or coil water is the pre-requisite for attributing sampled xylem water to different natural or artificial water sources. We therefore reiterate that for an ideal tracer recovery, the number of sampling locations or replicates, the applied tracer one normation, the tracer application, the timing and place of sampling and the sampling method are crucial to derive mean information from the experimental data.

Good-practice examples of interdisciplinary experimental approaches

In the Special Priority Program (SPP 1689) on Ecosystem Nutrition (Lang et al., 2016), a cohort of soil scientists, ecophysiologists, hydrologists, microbiologists, geologists, geochemists and computer sciences aimed at a better understanding of ecosystem nutrition strategies of European beech forests. Nutrient availability has been highlighted as the decisive factor of forest ecosystem productivity in more than 90 forest sites across the globe (Fernández-Martínez et al.,

2014). Therefore, the aim of this research initiative was to identify the processes, controls and organizing principles of phosphorus and nitrogen acquiring or recycling from the molecular scale (Ganta et al., 2020) to the catchment scale (Sohrt et al., 2019). To do so, a suite of experimental approaches has been applied. Here, we want to highlight a series of isotope tracer-based hillslope sprinkling experiments to investigate infiltration processes, subsurface flow and associated nutrient leaching at individual soil profiles (Makowski et al., 2020) at a lysimeter, at a hillslope trench and in a nearby stream (Rinderer et al., 2021). It could be shown that predominantly old water that was socied in the soil before the sprinkling experiment was discharged from the forest stands. Significant phosphorus flushing time to the systematic time delay at deeper soil depth could be observed followed by chemostatic transport conditions during the rest of the 12 h sprinkling experiments. This suggests that phosphorus replenishment was in the order of minute to hoctrs in these European beech stands. However, the translocation of phosphorus from the forest floor to the mineral science, but be of high relevance at sites where the forest floor is the dominant source for the phosphorus nutrition of trees.

During the same sprinkling experiments, the isotopic treator c (deuterated water) was also monitored at various depths in soil profiles and in the stem of mature trees at multiple heights. The high-frequency data that was collected during the experiments using in-situ isotope probes (Voltema in and Weiler, 2014) showed a distinct isotopic profile in the soils of the hillslope and clearly identifiable breakthough curves with a delay of multiple days to weeks with increasing stem height (Seeger and Weiler, 2021). The find has suggest that a direct link between the instant isotopic signature measured in a tree stem and the isotopic signature in the foil profile without considering temporal delays is likely to lead to wrong identification of trees' source waters.

This is only one good-practice example of interdisciplinary experimental approaches covering many of the methods highlighted in Figure 2. Other good examples that are still ongoing and will soon yield interesting insights into ecohydrological processes and functioning are e.g., the EU COST (European Cooperation in Science and Technology) action WATSON (WATer isotopeS in the critical zONe, https://watson-cost.eu/) in which tracer hydrologists, soil scientists and modelers aim at advancing the understanding of water mixing in the critical zone by investigating ecohydrological processes of water exchange between vegetation, surface and subsurface water compartments. Another good-practice example is the

ISODRONES (https://www.isodrones.com/) project which aims to develop a framework that quantifies the importance of deep roots for the water balance across various environments. Finally, the DFG project CONFOR (Project number: 501530203) focuses on a quantification of the contribution of tree use of distinct deep soil water for tree health and forest stability for key forest species across Europe, a goal leveraging impressive interdisciplinary collaborations.

4 Challenges in modelling water transport

processes in ecosystems

One of the current challenges of ecohydrological modelling is predicting system responses to variability in e.g., climate or land use. Here, we summarize the potential of tracer aided models for cross-scale approaches and interdisciplinary research questic as.

Challenge to predict responses across scales

We need to improve our ability to predice responses of the different compartments of the SPAT to hydro-climatic variability, vegetation patterns and dy, arrives (Breshears, 2005). One of the challenges is that our experimental studies

Highlight ::

- March, pistic models informed by isotope tracers are a way to transfer process understanding in space (across biomes, climates, etc.) and time (predictions).
- Virtual experiments combined with field observations/experiments forming a feedback loop of iterative adaptation/modification can help to improve both the representation of the real world within models as well as the overall system understanding.
- Building new hybrid models and using machine learning to identify dominant drivers of isotopic dynamics in the SPAC helps to gain cross-disciplinary understanding.

predominantly cover the plot to catchment scale, while most societal questions are related to basin or continental scales. Emerging properties and processes that are relevant for one but irrelevant for another scale include, for instance, effective soil hydraulic conductivity and preferential flow. Scale-dependent properties such as hydraulic conductivity or dispersivity are prime examples of model parameters that need to be adjusted from measurements at small-scale experimental sites to the larger hillslope or catchment scale. At other times, the temporal and spatial resolutions of measurements to train models are too coarse to meaningfully capture most of the natural variability. This is problematic for several reasons: i) small spatio-temporal scale process dynamics remain insufficiently understood, ii) there is a significant lack of hierarchical understanding

(e.g., emergence of driving processes across scales), due to strong limits in linking the impact of structural features (such as soil type; land-use, species identity and abundance) and biophysical functioning of plant communities on e.g., soil-plantatmosphere feedbacks across scales. Together this significantly hampers our ability to successfully predict long-term and large-scale impacts of climate change related perturbations and associated legacy effects on the resilience of ecosystems (see Silva and Lambers, 2021).

Model-data connection

Mechanistic modelling of water fluxes and their drivers across spatio-temporal across spati data and model approaches. Therefore, we should aim for the development of mouelling frameworks that are able to identify the emergence of dominant processes across scales. We need to constrain levels of model complexity and devise sampling strategies specific to different spatio-temporal scales to train models at sufficient data frequency and spatial coverage. Virtual experiments carried out with process-based models (i.e. ... e c al., 2010) bear the potential to (i) point us towards specific processes and potential interactions that cannot be dire. 1y observed at our field sites, (ii) reveal data needs to better constrain the model's parameters and structure and vii) allow us to assess which tracers to apply where and at what concentration (see Chapter 2). This is paracetary necessary for large scale experiments where potential interactions, feedbacks and thresholds within the hydro ogic cycle are hard to foresee (Ketcheson et al., 2017; Price et al., 2010; Sutton and Price, 2022). Models can also be a means of upscaling from a hillslope to an entire catchment. Therefore, we need casespecific combinations of experime. ... and modelling frameworks that feed back to each other to advance our understanding of complex systems. This is a crucial step to gain enough in-depth process understanding to finally create transferrable datamodel integration frameworks. Without a process-based model it becomes increasingly difficult to predict interactions, thresholds and feedbacks within the observed system that eventually lead to consequences on larger scales. For example, based on observations alone it is quite difficult to confidently predict how changes of one element/variable within the catchment (e.g., cutting down one specific tree species) will affect the hydrologic cycle of the entire catchment. This is because there are countless processes and interactions that turn the cause (clearance of one tree species) into the eventual effect (more/less ET, changes in the water balance) (see examples of research at Hubbard Brook e.g., Campbell et al. (2021);

Federer (1990); Holmes and Likens (2016)). A sample campaign driven by a spatially-distributed model can point to locations and times where data is most informative. This said, it is imperative to maintain a continuous exchange between field work and model development to evaluate whether the model as representation of the real-world system is consistent with observations and whether or not there are processes (or parameterizations thereof) that are relevant but not (yet) included in the models. This allows for substantial improvements of the understanding of relevant natural or managed ecosystem processes.

Benefits of integrating tracers into process-based models

Tracer-aided models are versatile objects; they range from (i) non-isoto, ic models constrained (or simply challenged) externally by isotopic data (Sutanto et al., 2014), (ii) primarily non-isotopic indels, later extended to simulate time series in isotopic composition of a particular water flux (e.g., RWU, Couvrear et al. (2020), and (iii) "isotopic core" models, where isotopic information is used as variable inputs/parameter . a. d. stopic outputs are produced (Rothfuss et al., 2012; Sprenger et al., 2018; Zhou et al., 2022, 2021). Still, there is net (yet) a consensus on how to handle certain aspects of water partitioning relevant to the transport and distribution of tracers in process-based models. One example is the representation of green and blue water, the former becoming E. and the latter becoming runoff or groundwater recharge (McDonnell, 2014). In process-based models one can u. e dual or multi soil domains having different permeability and porosity values in order to model preferential flow with, fractures and macropores. The exchange between the domains can be governed by advection, diffusion or both (12, 200), which, on the one hand, can be a problem since it bears the risk of causing very different propagation behavious of the isotope tracer. However, on the other hand, this also means that tracers can be used to select the appropriate mode of water partitioning employed in the model and this will ultimately help differentiating between water that is held in small pores in the soil and water that percolates rapidly to deeper aquifers and streams. Similarly, recent developments demonstrate and highlight the value of the "StorAge-Selection" function concept as a coherent analytical framework describing non-uniform sampling of water fluxes from different water pools in a system (Benettin and Bertuzzo, 2018; Rinaldo et al., 2015). At the same time, plant water uptake is often still simulated as a simple mechanistic process extracting water from one domain governed by plant and climatic conditions. Such a simplified

representation can lead to modelled tracer concentrations that do not match measurements. Experiments labelling soil water of different depths with isotopic tracers in order to learn more about RWU can help to add some more complexity and realism to the models. It is increasingly accepted that mechanisms controlling plasticity in RWU are highly complex with strong interlinkages between water uptake, carbon sequestration and allocation as well as nutrient uptake and cycling (Deseano Diaz et al., 2022a). There are two families of RWU process-based models completing each other in the literature (Javaux et al., 2013): (i) the macroscopic, effective models (featuring e.g., a stress ^c, ctor, LAI) that are compatible with large-scale simulations because they are little demanding in parameter estimations and (ii) microscopic, descriptive models (e.g., R-SWMS (Javaux et al., 2008); Cplantbox (Zhou et al., 2020)), far more den anding in data for their parametrization but explicitly taking into account e.g., the role of root-soil and xylem resistance as well as stomatal aperture. However, novel in-situ high-frequency water isotope data sets offer a unique opportunit, to .st, validate or further develop the representation of small-scale process feedbacks of water cycling into existing nor els. High-frequency water stable isotope in-situ data allow for (i) the incorporation of vapor exchange between soil evaporation, transpiration and the atmosphere (Rothfuss et al., 2021), (ii) the testing of underlying hypotheses u the evaporation process (e.g., the location of the evaporation front, Rothfuss et al. (2015)), (iii) the investigation c. the process of RWU (e.g., how root hydraulic properties are distributed across the root system; Meunier et al. (201,), its spatio-temporal plasticity (Kühnhammer et al., 2022, 2020) and (iv) the incorporation of preferential uptake of di. cerent soil water sources (i.e., held at different tensions) in response to water stress conditions (Kühnhammer et al., 2020 into model structures. Recently, machine learning and artificial intelligence methods have been utilized in the eddy-co ariance and, to a lesser degree, gas-exchange chamber flux community. Starting with large and high resolution eddy co-variance data (Guevara-Escobar et al., 2021; Zhu et al., 2022), there have been recent developments to use e.g., random forest or support vector machine learning approaches to gap-fill and predict automatic chamber-based gas-exchange datasets that commonly have less data availability and larger singular gaps (Dahlmann et al., 2022). While this is still largely unexplored in isotope-enabled modelling, the high-frequency of stable isotope in-situ approaches provides a large data amount that would likely be able to train machine learning algorithms.

Interdisciplinarity in modelling approaches

As highlighted above in relation to the potential of interdisciplinary experimental approaches, different research disciplines frequently have different perspectives and resolutions of investigation, which may partly be due to differences in their historic roots. Considering RWU, plant ecophysiologists focus on the role of water uptake for plant productivity and hydrologists focus on the role of RWU to subsoil water cycling (e.g., Cocozza & Penna, 2021; Breshears, 2005; Bruin and Morgan, 2019). To achieve a holistic system understanding, it is crucial to not only loc' at, e.g., RWU through disciplinary glasses but to also include ecological dynamics (e.g., phenology; water-carbon-nu riep cycling), optimality principles and the associated feedbacks with the environment into the analysis (Breshears, 100.7 Centine et al., 2019; Stephens et al., 2021, Dubbert et al., 2022). For example, stomatal control, water uptake and 'ansi iration are not only related to soil moisture and atmospheric humidity but also to other factors: different plant sravies show different degrees of their leaf water potential controls, placing them in different positions within the gradic 't between isohydry (strong regulation of leaf water potential by stomatal conductance) and anisohydry (less strong valation) (Haberstroh et al., 2022; Martínez-Vilalta et al., 2014). Thus, the same water availability might lead to different transpiration fluxes depending on the species. It has also been observed that carbon allocation within the soil (ar 1 t hus the energy and substrate available to produce new roots that allow additional water uptake) is affected by vater vailability. It can differ among species (Hommel et al., 2016; Joseph et al., 2021) additionally contributing to the above-mentioned species-specific effects on water fluxes, albeit on longer time scales. Moreover, the root system is developed foremost to optimize efficient nutrient uptake (Carvalho and Foulkes, 2018), hence trade-offs between nutrient and water acquisition particularly under drought need more attention. This can be achieved through building cross-disciplinary modelling frameworks that move away from 'simple' statistical mixing model approaches (as per Parnell (2008)) for e.g., RWU estimations, towards process-based models (see Rothfuss and Javaux (2017)) or creating new hybrid models based on current dominant hydrological modelling approaches of RWU (Dubbert et al., 2022). These modelling frameworks are another example of the fourth panel of Figure 1, where modelling, is represented by the third arrow reinforcing the interdisciplinary framework together with approaches and methodologies. In a recent review, Dubbert et al. (2022) summarize how the creation of hybrid models such as through i) the integration of

physiological process feedbacks into Bayesian approaches (water potential gradients, root distributions, water-nutrient uptake feedbacks, travel time estimates; e.g., Seeger and Weiler (2021); Kühnhammer et al. (2020)) or ii) the integration of Bayesian statistics into hydrodynamic approaches (e.g., De Deurwaerder et al. (2020)) might help to overcome current limitations in predicting spatio-temporal dynamics in RWU under non-stationary conditions.

Concluding remarks

We hope that our shared thoughts and ideas will inspire new interdisciplinary olla, orations, as they are essential to address climate-induced changes in water fluxes through ecosystems. Expertise cross disciplines, such as hydrology, plant ecophysiology and soil science (and other disciplines), is urgently need i in order to help solve the myriad of pressing societal issues. Again, we think that a multidisciplinary approan needs to be followed in future studies to overcome limitations of our currently disciplinary separated reser ch e ctive is because what seems to be an artefact or an unexpected result in the eyes of one discipline, might have a k gical ex, anation in the view of another. What one discipline considers a boundary condition might be the study object of ther disciplines (e.g., Staudinger et al. (2019); see Figure 1). Other researchers have already highlighted the need to investigate interfaces across which water is exchanged between system compartments, but this requires us not the conceptualization of simple system boundaries and enable crosscompartmental approaches (see nentary by Bishop and Eklöf (2022)). The different points of view from colleagues from neighbouring disciplines c., help to solve via triangulation a common problem and help to better understand different processes and the scales at which they are relevant. Cross-disciplinary research needs to focus on solutions to preserve, restore and protect natural ecosystems against climate change impacts and develop adequate adaptation strategies. For example, we advocate synchronous observations of water, nutrient and CO_2 cycling to close knowledge gaps related to the tight links between water, carbon and nutrient cycling particularly under drought. In any case, a certain degree of openness to knowledge bases of unfamiliar disciplines is required to leave the "disciplinary" boundaries (see strategies by Woiwode and Froese (2021) for scholars). Here, community approaches such as the COST action WATSON are extremely valuable when

addressing key environmental problems linked to the sustainable management of water resources. Water stable isotopes are used as a common tool across disciplines to study water movement and partitioning from the vegetation canopy to the groundwater. Such research collectives are the perfect breeding ground for future interdisciplinary research initiatives that integrate field-, laboratory- and modelling approaches to study water flux dynamics under changing environmental conditions.



- Apply multi-tracer approaches (e.g., ²H, ¹⁸O, ¹⁵N and ¹³C)
- Tackle isotopic offsets between soil and plant water
- Determine isotopic variability of a diversity of plant species, ecosystems, and functional diversity levels
- Synchronize isotopic and ecophysiological temporal resolution of data
- Obtain high resolution measurements of plant's hydraulic conductance
- Develop creative approaches for isotope sampling (e.g., drone-based)
- Develop in-situ isotope measurement techniques for non-woody plant species
- Design sampling campaigns informed by a spatially-distributed isotope-enabled model
- Overcome effects of co-extracted/equilibrated organic compounds
- Define standard operating procedures for individual water extraction methods
- Compare in-situ water isotope measurement techniques
- Obtain in-situ water stable isotope data over longer time periods (> months to years)



- Identify soil water storage variability and water ages across various ecosystems
- Identify plant water sources and their water age variability across various ecosystems
- Apply multi-scale experimental approach (hypothesis testing at different spatial scales)

 Apply multi-scale experimental approach (hypothesis testing at different spatial scales)

 Identify dominant processes in terms of runoff response at the column, hillslope catchment scale

 Upscale plot/hillslope scale experimental findings to the catchment scale (e.g., via remote sensing)

• Combine interdisciplinary methods to answer the same open question.

• Already the design of future studies should include interdisciplinary thinking.

• Include stakeholders to study themes that are relevant to the society, policymaking



 Apply high-resolution data to predict system responses to natural and anthropogenically caused variability (e.g., climate or land-use change)

 Tackle limitations in cross-scale understanding of process drivers with regard to experimental studies mostly covering plot to catchment scales, while societal questions are often related to larger scales

 Identify dominant drivers and signal transduction of short-term (daily to sub-daily) isotopic changes in the SPAC through machine learning applications

- Combine tracer-based modeling and experimental field work exploring catchment response for different environmental conditions
- Conduct virtual experiments with process-based, tracer-enabled models
- · Build cross-disciplinary modelling frameworks
- Create new hybrid models based on current dominant hydrological modelling approaches incorporating insights from biological disciplines

Figure 2. A summary of future ways forward in terms of methods, experiments and modelling in an interdisciplinary framework to trace water fluxes through the SPAC: We suggest developing standardized sampling procedures and comparison of in-situ-measuring techniques for high resolution tracer tests for a diversity of plant species and ecosystems. Already the design of experiments should involve experts from several disciplines and hypothesis should be tested at the scale of soil columns, microcosms in the lab, hillslopes and forest stands as (depicted by small icons). Tracer-based modelling, experimental fieldwork and innovative sampling techniques such as drones and satellites (shown as small icons) should be combined to upscale our process understanding to the watershed- or landscape-scale where scientific advancement has an impact on societal questions.

We advocate for future and more widespread interdisciplinary work leveraging the cross-cutting methodological, experimental, and modelling approaches highlighted in this paper (Figure 2) and furthermore, future reflections about not only *what* tools are used to create these interdisciplinary frameworks but also *for t i pw* interdisciplinary teams come together and succeed in terms of initiation, communication, conceptual exchange and subsequent conclusions and output resulting in impacts across multiple disciplines. Figure 2 summarizes provising future directions in terms of methods, experimental approaches and modelling in an interdisciplinary framework to crace water fluxes through the SPAC.

Data availability

No data are associated with this manuscript.

Competing interests

The authors declare that they have no conflict of interest.

Author contributions

Funding acquisition: NO, MR, MD, Jaane Krüger. NO, MR, MD drafted t' e m nuscript. NC, MR and NO drafted the figures. All authors contributed to and reviewed the manuscript.

Funding

The workshop and opinion paper publication fees were fand dby the "Heidelberger Akademie der Wissenschaften".

Acknowledgments

We thank student assistant Fabian Fritz for helping to prepare and run the workshop.

Graphical abstract and Figure 1 created viu. assistance from BioRender.com. Icons for graphical abstract and Figure 2

downloaded from iconscout.com.

References

- Al-Ali, Z.M., Abdullah, M.M., Asadalla, N.B., Gholoum, M., 2020. A comparative study of remote sensing classification methods for monitoring and assessing desert vegetation using a UAV-based multispectral sensor. Environ Monit Assess 192, 389. https://doi.org/10.1007/s10661-020-08330-1
- Allen, M.F., 2007. Mycorrhizal Fungi: Highways for Water and Nutrients in Arid Soils. Vadose Zone J. 6, 291–297. https://doi.org/10.2136/vzj2006.0068
- Allen, S.T., Kirchner, J.W., 2022. Potential Effects of Cryogenic Extraction Biases on Plant Water Source Partitioning Inferred from Xylem Water Isotope Ratios. Hydrol. Process. 36, e14483. https://doi.org/10.1002/hyp.14483
- Allen, S.T., Kirchner, J.W., Braun, S., Siegwolf, R.T.W., Goldsmith, G.R., 2019. Seasonal c igins of soil water used by trees. Hydrol. Earth Syst. Sci. 23, 1199–1210. https://doi.org/10.5194/hess-23-1199-2019
- Amin, A., Zuecco, G., Marchina, C., Engel, M., Penna, D., McDonnell, J.J., Borga, M., 2 *i*21. No evidence of isotopic fractionation in olive trees (Olea europaea): a stable isotope tracing experiment. Hydrol Sci J 66, 2415–2430. https://doi.org/10.1080/02626667.2021.1987440
- Araguás-Araguás, L., Rozanski, K., Gonfiantini, R., Louvat, D., 1995. Isotope effe. s accompanying vacuum extraction of soil water for stable isotope analyses. J. Hydrol. 168, 159–171. https://doi.org/10.1015/2022_1694(94)02636-P
- Asbjornsen, H., Goldsmith, G.R., Alvarado-Barrientos, M.S., Rebel, K., Osch, FT.V., Rietkerk, M., Chen, J., Gotsch, S., Tobón, C., Geissert, D.R., Gómez-Tagle, A., Vache, K., Dawson, T.E., 2011 Econ Prological advances and applications in plant-water relations research: a review. J Plant Ecol 4, 3–22. https://doi.org/11.1093/jpe/rtr005
- Aubert, A.H., Gascuel-Odoux, C., Gruau, G., Akkal, N., Faucheux, Y., Fauch, Y., Grimaldi, C., Hamon, Y., Jaffrézic, A., Lecoz-Boutnik, M., Molénat, J., Petitjean, P., Ruiz, L., Merot, P., 2012 So. 'te transport dynamics in small, shallow groundwater-dominated agricultural catchments: insights from a high-frequinci, multisolute 10 yr-long monitoring study. Hydrol. Earth Syst. Sci. 17, 1379–1391. https://doi.org/10.5194/hess-17-1379-201.
- Baluja, J., Maria P. Diago, Pedro Balda, Roberto Zorer, Fra. co Meggio, Fermin Morales, Javier Tardaguila, 2012. Assessment of vineyard water status variability by thermal and mullisgestrate imagery using an unmanned aerial vehicle (UAV). Irrigation science 30, 511–522. https://doi.org/10.1007/s00271-012- *13*82-9
- Barbeta, A., Burlett, R., Martín-Gómez, P., Fré, ville, B., Devert, N., Wingate, L., Domec, J.-C., Ogée, J., 2022. Evidence for distinct isotopic compositions of sap and tissue weight in tree stems: consequences for plant water source identification. New Phytol 233, 1121–1132. https://doi.org/10.111./np. 17857
- Barbeta, A., Jones, S.P., Clavé, L., Wing, A. J., Gimeno, T.E., Fréjaville, B., Wohl, S., Ogée, J., 2019. Unexplained hydrogen isotope offsets complicate the ide tific, tion and quantification of tree water sources in a riparian forest. Hydrol. Earth Syst. Sci. 23, 2129–2146. https://doi.org/10.5194/hess-23-2129-2019
- Becker, M.W., Coplen, T.B., 2001. Jse of deuterated water as a conservative artificial groundwater tracer. Hydrogeol. J. 9, 512–516. https://doi.org/10.1007/s100400100157
- Benettin, P., Bertuzzo, E., 2018. *tran*-SAS v1.0: a numerical model to compute catchment-scale hydrologic transport using StorAge Selection functions. Geosci. Model Dev. 11, 1627–1639. https://doi.org/10.5194/gmd-11-1627-2018
- Benettin, P., Nehemy, M.F., Asadollahi, M., Pratt, D., Bensimon, M., McDonnell, J.J., Rinaldo, A., 2021. Tracing and Closing the Water Balance in a Vegetated Lysimeter. Water Resour. Res. 57, e2020WR029049. https://doi.org/10.1029/2020WR029049
- Benettin, P., Queloz, P., Bensimon, M., McDonnell, J.J., Rinaldo, A., 2019. Velocities, Residence Times, Tracer Breakthroughs in a Vegetated Lysimeter: A Multitracer Experiment. Water Resour. Res. 55, 21–33. https://doi.org/10.1029/2018WR023894
- Benettin, P., Rodriguez, N.B., Sprenger, M., Kim, M., Klaus, J., Harman, C.J., van der Velde, Y., Hrachowitz, M., Botter, G., McGuire, K.J., Kirchner, J.W., Rinaldo, A., McDonnell, J.J., 2022. Transit Time Estimation in Catchments: Recent Developments and Future Directions. Water Resour. Res. 58, e2022WR033096. https://doi.org/10.1029/2022WR033096

- Berman, E.S.F., Gupta, M., Gabrielli, C., Garland, T., McDonnell, J.J., 2009. High-frequency field-deployable isotope analyzer for hydrological applications. Water Resour. Res. 45, W10201.
- Beyer, M., Kühnhammer, K., Dubbert, M., 2020. In situ measurements of soil and plant water isotopes: a review of approaches, practical considerations and a vision for the future. Hydrol. Earth Syst. Sci. 24, 4413–4440. https://doi.org/10.5194/hess-24-4413-2020
- Bhaskar, R., Danermark, B., Price, L., 2017. Interdisciplinarity and Wellbeing: A Critical Realist General Theory of Interdisciplinarity. Routledge, London. https://doi.org/10.4324/9781315177298
- Birkel, C., Dunn, S.M., Tetzlaff, D., Soulsby, C., 2010. Assessing the value of high-resolution isotope tracer data in the stepwise development of a lumped conceptual rainfall-runoff model. Hydrol. Process. 24, 2335–2348. https://doi.org/10.1002/hyp.7763
- Birkel, C., Soulsby, C., Tetzlaff, D., 2011. Modelling catchment-scale water storage dynamics: reconciling dynamic storage with tracerinferred passive storage. Hydrol. Process. 25, 3924–3936. https://doi.org/10.1002/hyp. 201
- Bishop, K., Eklöf, K., 2022. Boundary-Crossing Field Research Marks the Way to Evider ce-Lased Management of Mercury in Forest Landscapes. Geophys. Res. Biogeosci. 127, e2022JG007065. https://doi.org/10.1027/2012JG007065
- Blanchfield, P.J., Rudd, J.W.M., Hrenchuk, L.E., Amyot, M., Babiarz, C.L., Beaty, T.G., 3odaly, R.A.D., Branfireun, B.A., Gilmour, C.C., Graydon, J.A., Hall, B.D., Harris, R.C., Heyes, A., Hintelmann, H., Yurley, J.P., Kelly, C.A., Krabbenhoft, D.P., Lindberg, S.E., Mason, R.P., Paterson, M.J., Podemski, C.L., Sandilands, K.A., South, orth, G.R., St Louis, V.L., Tate, L.S., Tate, M.T., 2022. Experimental evidence for recovery of mercury-contaminated fish populations. Nature 601, 74–78. https://doi.org/10.1038/s41586-021-04222-7
- Bouaziz, L.J.E., Aalbers, E.E., Weerts, A.H., Hegnauer, M., Buiteveld H. Lammersen, R., Stam, J., Sprokkereef, E., Savenije, H.H.G., Hrachowitz, M., 2022. Ecosystem adaptation to climate change: ne sensitivity of hydrological predictions to time-dynamic model parameters. Hydrol. Earth Syst. Sci. 26, 1295–1218. https://doi.org/10.5194/hess-26-1295-2022
- Bouaziz, L.J.E., Steele-Dunne, S.C., Schellekens, J., Weet, A.H., Stam, J., Sprokkereef, E., Winsemius, H.H.C., Savenije, H.H.G., Hrachowitz, M., 2020. Improved Understanding of the Link Between Catchment-Scale Vegetation Accessible Storage and Satellite-Derived Soil Water Index. Water Reso. r. Res. 50, e2019WR026365. https://doi.org/10.1029/2019WR026365
- Braden-Behrens, J., Markwitz, C., Knohl, A., 2019. E'ay ova.iance measurements of the dual-isotope composition of evapotranspiration. Agric. For. Meteorol. 269–270, 203–219. http://coi.org/10.1016/j.agrformet.2019.01.035
- Brand, W.A., Geilmann, H., Crosson, E.R., RC¹a, C. V., 2009. Cavity ring- down spectroscopy versus high- temperature conversion isotope ratio mass spectrometry; c case tudy on δ²H and δ¹⁸O of pure water samples and alcohol/water mixtures. Rapid Commun Mass Spectrom 23, 187, -18, 4. https://doi.org/10.1002/rcm.4083
- Brandt, M., Tucker, C.J., Kariryaa, A., Yasn ussen, K., Abel, C., Small, J., Chave, J., Rasmussen, L.V., Hiernaux, P., Diouf, A.A., Kergoat, L., Mertz, O., Ig J, C. Gieseke, F., Schöning, J., Li, S., Melocik, K., Meyer, J., Sinno, S., Romero, E., Glennie, E., Montagu, A., Dendonc. er, M., ensholt, R., 2020. An unexpectedly large count of trees in the West African Sahara and Sahel. Nature 587, 78–82. https://doi.org/10.1038/s41586-020-2824-5
- Brantley, S.L., McDowell, W.H., Detrich, W.E., White, T.S., Kumar, P., Anderson, S.P., Chorover, J., Lohse, K.A., Bales, R.C., Richter, D.D., Grant, G., Gaillardet, J., 2017. Designing a network of critical zone observatories to explore the living skin of the terrestrial Earth. Earth Surf. Dyn. 5, 841–860. https://doi.org/10.5194/esurf-5-841-2017
- Breshears, D.D., 2005. An Ecologist's Perspective of Ecohydrology. Bull. Ecol. Soc. Am. 86, 296-300.
- Brinkmann, N., Eugster, W., Buchmann, N., Kahmen, A., 2019. Species-specific differences in water uptake depth of mature temperate trees vary with water availability in the soil. Plant Biol. 21, 71–81. https://doi.org/10.1111/plb.12907
- Brinkmann, N., Seeger, S., Weiler, M., Buchmann, N., Eugster, W., Kahmen, A., 2018. Employing stable isotopes to determine the residence times of soil water and the temporal origin of water taken up by Fagus sylvatica and Picea abies in a temperate forest. New Phytol. 219, 1300–1313. https://doi.org/10.1111/nph.15255
- Bruin, W.B. de, Morgan, M.G., 2019. Reflections on an interdisciplinary collaboration to inform public understanding of climate change, mitigation, and impacts. PNAS 116, 7676–7683. https://doi.org/10.1073/pnas.1803726115

- Büntgen, U., Urban, O., Krusic, P.J., Rybníček, M., Kolář, T., Kyncl, T., Ač, A., Koňasová, E., Čáslavský, J., Esper, J., Wagner, S., Saurer, M., Tegel, W., Dobrovolný, P., Cherubini, P., Reinig, F., Trnka, M., 2021. Recent European drought extremes beyond Common Era background variability. Nat. Geosci. 14, 190–196. https://doi.org/10.1038/s41561-021-00698-0
- Burke, A., 2006. Savanna trees in Namibia—Factors controlling their distribution at the arid end of the spectrum. FLORA 201, 189–201. https://doi.org/10.1016/j.flora.2005.06.011
- Campbell, J.L., Rustad, L.E., Bailey, S.W., Bernhardt, E.S., Driscoll, C.T., Green, M.B., Groffman, P.M., Lovett, G.M., McDowell, W.H., McGuire, K.J., Rosi, E.J., 2021. Watershed studies at the Hubbard Brook Experimental Forest: Building on a long legacy of research with new approaches and sources of data. Hydrol. Process. 35, e14016. https://doi.org/10.1002/hyp.14016
- Cardon, Z.G., Stark, J.M., Herron, P.M., Rasmussen, J.A., 2013. Sagebrush carrying out hydraulic lift enhances surface soil nitrogen cycling and nitrogen uptake into inflorescences. PNAS 110, 18988–18993. https://doi.org/10.1073/pnas.1311314110
- Carlyle-Moses, D.E., Iida, S., Germer, S., Llorens, P., Michalzik, B., Nanko, K., Tanaka, T., Tisch, A., Levia, D.F., 2020. Commentary: What We Know About Stemflow's Infiltration Area. Front. for. glob. change. 3.
- Carvalho, P., Foulkes, M.J., 2018. Roots and Uptake of Water and Nutrients, in: M-yer. K.A. (Ed.), Encyclopedia of Sustainability Science and Technology. Springer, New York, NY, pp. 1–24. https://doi.or/11100//978-1-4939-2493-6_195-3
- Cernusak, L.A., Barbour, M.M., Arndt, S.K., Cheesman, A.W., English, N.B. Fen ¹ T.S., Helliker, B.R., Holloway-Phillips, M.M., Holtum, J.A.M., Kahmen, A., McInerney, F.A., Munksgaard, N.C., imoi in, K.A., Song, X., Stuart-Williams, H., West, J.B., Farquhar, G.D., 2016. Stable isotopes in leaf water of terre. al plants. Plant Cell Environ. 39, 1087–1102. https://doi.org/10.1111/pce.12703
- Chang, E., Wolf, A., Gerlein-Safdi, C., Caylor, K.K., 2016. Improved re 500 of volatile organic compounds for laser-based spectroscopy of water isotopes. Rapid Commun. Mass Spectrom. 30 784 790. https://doi.org/10.1002/rcm.7497
- Chappell, N.A., Jones, T.D., Tych, W., 2017. Sampling free y for water quality variables in streams: Systems analysis to quantify minimum monitoring rates. Water Research 123, 49–5. https://doi.org/10.1016/j.watres.2017.06.047
- Chen, Y., Helliker, B.R., Tang, X., Li, F., Zhou, Y., Son, X., 2020. Stem water cryogenic extraction biases estimation in deuterium isotope composition of plant source water. P'(A 11., 33345-33350. https://doi.org/10.1073/pnas.2014422117
- Cocozza, C., Penna, D., 2022. Towards a more action of a plague between hydrologists and ecophysiologists for interdisciplinary studies in forest ecosystems. Sci. Total Environ. 37, 1, 3877. https://doi.org/10.1016/j.scitotenv.2021.150877
- Coenders-Gerrits, A.M.J., van der Ent, R.J. Bugaaro, T.A., Wang-Erlandsson, L., Hrachowitz, M., Savenije, H.H.G., 2014. Uncertainties in transpiration estimates. Nature 50⁻⁵ E1-E2. https://doi.org/10.1038/nature12925
- Couvreur, V., Rothfuss, Y., Meunier T., Balac, T., Biron, P., Durand, J.-L., Richard, P., Javaux, M., 2020. Disentangling temporal and population variability in p ant r ot water uptake from stable isotopic analysis: when rooting depth matters in labeling studies. Hydrol. Earth Syst. Sci. 21 2007-3075. https://doi.org/10.5194/hess-24-3057-2020
- Dahlmann, A., Hoffmann, M., Verch, G., Schmidt, M., Sommer, M., Augustin, J., Dubbert, M., 2022. Measuring evapotranspiration on an eroded cropland by an automated and mobile chamber system: gap filling strategies and impact of soil type and topsoil removal. Hydrol. Earth Syst. Sci. Discuss. 1–37. https://doi.org/10.5194/hess-2022-323
- de Boer-Euser, T., McMillan, H.K., Hrachowitz, M., Winsemius, H.C., Savenije, H.H.G., 2016. Influence of soil and climate on root zone storage capacity. Water Resour. Res. 52, 2009–2024. https://doi.org/10.1002/2015WR018115
- De Deurwaerder, H.P.T., Visser, M.D., Detto, M., Boeckx, P., Meunier, F., Kuehnhammer, K., Magh, R.-K., Marshall, J.D., Wang, L., Zhao, L., Verbeeck, H., 2020. Causes and consequences of pronounced variation in the isotope composition of plant xylem water. Biogeosciences 17, 4853–4870. https://doi.org/10.5194/bg-17-4853-2020
- Deseano Diaz, P.A., van Dusschoten, D., Kübert, A., Brüggemann, N., Javaux, M., Merz, S., Vanderborght, J., Vereecken, H., Dubbert, M., Rothfuss, Y., 2022a. Response of a grassland species to dry environmental conditions from water stable isotopic monitoring: no evident shift in root water uptake to wetter soil layers. Plant Soil. https://doi.org/10.1007/s11104-022-05703-y

- Deseano Diaz, P.A., van Dusschoten, D., Kübert, A., Brüggemann, N., Javaux, M., Merz, S., Vanderborght, J., Vereecken, H., Dubbert, M., Rothfuss, Y., 2022b. Response of a grassland species to dry environmental conditions from water stable isotopic monitoring: no evident shift in root water uptake to wetter soil layers. Plant Soil. https://doi.org/10.1007/s11104-022-05703-y
- Dick, J., Tetzlaff, D., Bradford, J., Soulsby, C., 2018. Using repeat electrical resistivity surveys to assess heterogeneity in soil moisture dynamics under contrasting vegetation types. J. Hydrol. 559, 684–697. https://doi.org/10.1016/j.jhydrol.2018.02.062
- Didion- Gency, M., Bachofen, C., Buchmann, N., Gessler, A., Morin, X., Vicente, E., Vollenweider, P., Grossiord, C., 2021. Interactive effects of tree species mixture and climate on foliar and woody trait variation in a widely distributed deciduous tree. Funct. Ecol. 2397–2408. https://doi.org/10.1111/1365-2435.13898
- Dubbert, M., Couvreur, V., Kübert, A., Werner, C., 2022. Plant water uptake modelling: added value of cross-disciplinary approaches. Plant Biol. online first. https://doi.org/10.1111/plb.13478
- Dubbert, M., Cuntz, M., Piayda, A., Maguás, C., Werner, C., 2013. Partitioning evapotranspiration Testing the Craig and Gordon model with field measurements of oxygen isotope ratios of evaporativ: frixes. J. Hydrol. 496, 142–153. https://doi.org/10.1016/j.jhydrol.2013.05.033
- Dubbert, M., Cuntz, M., Piayda, A., Werner, C., 2014. Oxygen isotope signatures of transpired water vapor: the role of isotopic nonsteady-state transpiration under natural conditions. New Phytol. 203, 1242- '252. https://doi.org/10.1111/nph.12878
- Dubbert, M., Kübert, A., Werner, C., 2017. Impact of Leaf Traits on Temporal 'ynau ics of Transpired Oxygen Isotope Signatures and Its Impact on Atmospheric Vapor. Front. Plant Sci. 8. https://doi.org/10.33c?'.pls.2017.00005
- Ellsäßer, F., Röll, A., Ahongshangbam, J., Waite, P.-A., Hendrayanto Schuldt, B., Hölscher, D., 2020. Predicting Tree Sap Flux and Stomatal Conductance from Drone-Recorded Surface Ter per dur s in a Mixed Agroforestry System—A Machine Learning Approach. Remote Sens. 12, 4070. https://doi.org/10.3200/i.12244070
- Ellsäßer, F., Stiegler, C., Röll, A., June, T., Hendrayanto, K. bl. A., Hölscher, D., 2021. Predicting evapotranspiration from drone-based thermography a method comparison in a tropical oir palm plantation. Biogeosciences 18, 861–872. https://doi.org/10.5194/bg-18-861-2021
- Federer, C.A., 1990. Thirty Years of Hydrometeorologic Sata at the Hubbard Brook Experimental Forest. Northeastern Forest Experiment Station, U.S. Department of Agriculture, Foregard Scivice.
- Fenicia, F., McDonnell, J.J., Savenije, H.H.G., 2008. Learning from model improvement: On the contribution of complementary data to process understanding. Water Resol. Res 44. https://doi.org/10.1029/2007WR006386
- Fernández-Martínez, M., Vicca, S., Janssens, A., Sardans, J., Luyssaert, S., Campioli, M., Chapin, F.S., Ciais, P., Malhi, Y., Obersteiner, M., Papale, D., Piao, S.L., Reich, teir, M., Rodà, F., Peñuelas, J., 2014. Addendum: Nutrient availability as the key regulator of global forest carbon balance. Ne 'ure Clim Change 4, 643–643. https://doi.org/10.1038/nclimate2282
- Ferrio, J.P., Cuntz, M., Offerman, C., siegwolf, R., Saurer, M., Gessler, A., 2009. Effect of water availability on leaf water isotopic enrichment in beech seecings shows limitations of current fractionation models. Plant Cell Environ. 32, 1285–1296. https://doi.org/10.1111/j...565-3040.2009.01996.x
- Ferrio, J.P., Pou, A., Florez-Sarasa, I., Gessler, A., Kodama, N., Flexas, J., Ribas-Carbó, M., 2012. The Péclet effect on leaf water enrichment correlates with leaf hydraulic conductance and mesophyll conductance for CO2. Plant Cell Environ. 35, 611–625. https://doi.org/10.1111/j.1365-3040.2011.02440.x
- Fresne, M., Chun, K.P., Hrachowitz, M., McGuire, K.J., Schoppach, R., Klaus, J., 2023. Importance of tree diameter and species for explaining the temporal and spatial variations of xylem water δ¹⁸O and δ²H in a multi-species forest. Ecohydrology n/a, e2545. https://doi.org/10.1002/eco.2545
- Gaj, M., Beyer, M., Koeniger, P., Wanke, H., Hamutoko, J., Himmelsbach, T., 2016. In situ unsaturated zone water stable isotope (¹⁸O and ²H) measurements in semi-arid environments: a soil water balance. Hydrol. Earth Syst. Sci. 20, 715–731. https://doi.org/10.5194/hess-20-715-2016
- Gaj, M., Kaufhold, S., Koeniger, P., Beyer, M., Weiler, M., Himmelsbach, T., 2017a. Mineral mediated isotope fractionation of soil water. Rapid Commun. Mass Spectrom. 31, 269–280. https://doi.org/10.1002/rcm.7787

- Gaj, Marcel, Kaufhold, S., McDonnell, J.J., 2017b. Potential limitation of cryogenic vacuum extractions and spiked experiments. Rapid Commun. Mass Spectrom. https://doi.org/10.1002/rcm.7850
- Gamon, J.A., Peñuelas, J., Field, C.B., 1992. A narrow-waveband spectral index that tracks diurnal changes in photosynthetic efficiency. Remote Sens. Environ. 41, 35–44. https://doi.org/10.1016/0034-4257(92)90059-S
- Ganta, P.B., Kühn, O., Ahmed, A.A., 2020. QM/MM Molecular Dynamics Investigation of the Binding of Organic Phosphates to the 100 Diaspore Surface. Front. for. glob. change. 3.
- Gao, H., Hrachowitz, M., Schymanski, S.J., Fenicia, F., Sriwongsitanon, N., Savenije, H.H.G., 2014. Climate controls how ecosystems size the root zone storage capacity at catchment scale. Geophys. Res. Lett. 41, 7916–7923. https://doi.org/10.1002/2014GL061668
- Gentine, P., D'Odorico, P., Lintner, B.R., Sivandran, G., Salvucci, G., 2012. Interdepend ice of climate, soil, and vegetation as constrained by the Budyko curve. Geophys. Res. Lett. 39. https://doi.org/10.1029/2012GL 053492
- Gentine, P., Green, J.K., Guérin, M., Humphrey, V., Seneviratne, S.I., Zhang, Y., Zhou, S., '019 Coupling between the terrestrial carbon and water cycles—a review. Environ. Res. Lett. 14, 083003. https://doi.org/10/108.^1/48-9326/ab22d6
- Gessler, A., Bächli, L., Rouholahnejad Freund, E., Treydte, K., Schaub, M., Haer, M., Weiler, M., Seeger, S., Marshall, J., Hug, C., Zweifel, R., Hagedorn, F., Rigling, A., Saurer, M., Meusburger, K., 2022. Drought reduces water uptake in beech from the drying topsoil, but no compensatory uptake occurs from deeper soil layers. New Phytol. 233, 194–206. https://doi.org/10.1111/nph.17767
- Gong, Y., Yang, K., Lin, Z., Fang, S., Wu, X., Zhu, R., Peng, Y., 2021. Key tote estimation of leaf area index (LAI) with unmanned aerial vehicle (UAV) imaging for different rice cultivars thread on the entire growing season. Plant Methods 17, 88. https://doi.org/10.1186/s13007-021-00789-4
- Gonzalez-Ollauri, A., Stokes, A., Mickovski, S.B., 2020. A povel framework to study the effect of tree architectural traits on stemflow yield and its consequences for soil-water dynamics. J n. drol. 582, 124448. https://doi.org/10.1016/j.jhydrol.2019.124448
- Good, S.P., Soderberg, K., Guan, K., King, E.G., Scanlon, ^T.M., Caylor, K.K., 2014. δ²H isotopic flux partitioning of evapotranspiration over a grass field following a wate ¹ 'se and subsequent dry down. Water Resour. Res 50, 1410–1432. https://doi.org/10.1002/2013WR014333
- Griffis, T.J., Sargent, S.D., Lee, X., Baker, J.M., Gree, J., Erickson, M., Zhang, X., Billmark, K., Schultz, N., Xiao, W., Hu, N., 2010. Determining the Oxygen Isotope C mpo. tion of Evapotranspiration Using Eddy Covariance. Boundary-Layer Meteorol 137, 307–326. https://doi.org/10.1007/s '05-5-010-9529-5
- Guderle, M., Bachmann, D., Milcu, A., Gockele, A., Bechmann, M., Fischer, C., Roscher, C., Landais, D., Ravel, O., Devidal, S., Roy, J., Gessler, A., Buchmann, M., Wigelt, A., Hildebrandt, A., 2018. Dynamic niche partitioning in root water uptake facilitates efficient water use in mole diverse grassland plant communities. Funct. Ecol. 32, 214–227. https://doi.org/10.1111/1365-2435.12948
- Guevara-Escobar, A., González-Sosa, E., Cervantes-Jiménez, M., Suzán-Azpiri, H., Queijeiro-Bolaños, M.E., Carrillo-Ángeles, I., Cambrón-Sandoval, V.H., 2021. Machine learning estimates of eddy covariance carbon flux in a scrub in the Mexican highland. Biogeosciences 18, 367–392. https://doi.org/10.5194/bg-18-367-2021
- Guo, L., Mount, G.J., Hudson, S., Lin, H., Levia, D., 2020. Pairing geophysical techniques improves understanding of the near-surface Critical Zone: Visualization of preferential routing of stemflow along coarse roots. Geoderma 357, 113953. https://doi.org/10.1016/j.geoderma.2019.113953
- Haberstroh, S., Lobo-do-Vale, R., Caldeira, M.C., Dubbert, M., Cuntz, M., Werner, C., 2022. Plant invasion modifies isohydricity in Mediterranean tree species. Funct. Ecol. 36, 2384–2398. https://doi.org/10.1111/1365-2435.14126
- Hafner, B.D., Hesse, B.D., Grams, T.E.E., 2021. Friendly neighbours: Hydraulic redistribution accounts for one quarter of water used by neighbouring drought stressed tree saplings. Plant Cell Environ. 44, 1243–1256. https://doi.org/10.1111/pce.13852

- Hanson, P.J., Gill, A.L., Xu, X., Phillips, J.R., Weston, D.J., Kolka, R.K., Riggs, J.S., Hook, L.A., 2016. Intermediate-scale communitylevel flux of CO₂ and CH₄ in a Minnesota peatland: putting the SPRUCE project in a global context. Biogeochemistry 129, 255– 272. https://doi.org/10.1007/s10533-016-0230-8
- Harris, R.C., Rudd, J.W.M., Amyot, M., Babiarz, C.L., Beaty, K.G., Blanchfield, P.J., Bodaly, R.A., Branfireun, B.A., Gilmour, C.C., Graydon, J.A., Heyes, A., Hintelmann, H., Hurley, J.P., Kelly, C.A., Krabbenhoft, D.P., Lindberg, S.E., Mason, R.P., Paterson, M.J., Podemski, C.L., Robinson, A., Sandilands, K.A., Southworth, G.R., St. Louis, V.L., Tate, M.T., 2007. Whole-ecosystem study shows rapid fish-mercury response to changes in mercury deposition. PNAS 104, 16586–16591. https://doi.org/10.1073/pnas.0704186104
- Hendry, M.J., Richman, B., Wassenaar, L.I., 2011. Correcting for Methane Interferences on δ^2 H and δ^{18} O Measurements in Pore Water Using H₂O (liquid)-H₂O (vapor) Equilibration Laser Spectroscopy. Anal. Chem. 83, 5789–5796. https://doi.org/10.1021/ac201341p
- Hintelmann, H., Harris, R., Heyes, A., Hurley, J.P., Kelly, C.A., Krabbenhoft, D.P., Lindburg, S., Rudd, J.W.M., Scott, K.J., St.Louis, V.L., 2002. Reactivity and Mobility of New and Old Mercury Deposition in a Bouval Ferrest Ecosystem during the First Year of the METAALICUS Study. Environ. Sci. Technol. 36, 5034–5040. https://doi.org/10.1021/es025572t
- Hissler, C., Martínez-Carreras, N., Barnich, F., Gourdol, L., Iffly, J.F., Juiller, t. J., ¹Jaus, J., Pfister, L., 2021. The Weierbach experimental catchment in Luxembourg: A decade of critical zone mon. oring in a temperate forest - from hydrological investigations to ecohydrological perspectives. Hydrol. Process. 35, e¹4140 https://doi.org/10.1002/hyp.14140
- Ho, C.K., 2000. Dual porosity vs. dual permeability models of matrix diffusion in the ctured rock. Sandia National Laboratories.
- Holmes, R.T., Likens, G.E., 2016. Hubbard Brook: The Story of a Cerest Ecosystem, Hubbard Brook. Yale University Press. https://doi.org/10.12987/9780300220780
- Hommel, R., Siegwolf, R., Saurer, M., Farquhar, G.D., K.yler Z., Jerrio, J.P., Gessler, A., 2014. Drought response of mesophyll conductance in forest understory species – impacts of vater-use efficiency and interactions with leaf water movement. Physiol. Plant. 152, 98–114. https://doi.org/10.1111/pp¹ 12160
- Hommel, R., Siegwolf, R., Zavadlav, S., Arend, M., Scha, b, M., Galiano, L., Haeni, M., Kayler, Z.E., Gessler, A., 2016. Impact of interspecific competition and drought in u. allocation of new assimilates in trees. Plant Biol. 18, 785–796. https://doi.org/10.1111/plb.12461
- Hrachowitz, M., Savenije, H., Bogaard, T.A., *Tet.* 'aff, D., Soulsby, C., 2013. What can flux tracking teach us about water age distribution patterns and their temporal dynamics 'Hya.ol. Earth Syst. Sci. 17, 533–564. https://doi.org/10.5194/hess-17-533-2013
- Hrachowitz, M., Stockinger, M., Coenders-Corrits, M., van der Ent, R., Bogena, H., Lücke, A., Stumpp, C., 2021. Reduction of vegetation-accessible water storage capacity after deforestation affects catchment travel time distributions and increases young water fractions in a headwater communication. Hydrol. Earth Syst. Sci. 25, 4887–4915. https://doi.org/10.5194/hess-25-4887-2021
- Hubbard, S.S., Williams, K.H., Aga. val, D., Banfield, J., Beller, H., Bouskill, N., Brodie, E., Carroll, R., Dafflon, B., Dwivedi, D., Falco, N., Faybishenko, B., Maxy ell, R., Nico, P., Steefel, C., Steltzer, H., Tokunaga, T., Tran, P.A., Wainwright, H., Varadharajan, C., 2018. The East River, Colorado, Watershed: A Mountainous Community Testbed for Improving Predictive Understanding of Multiscale Hydrological–Biogeochemical Dynamics. Vadose Zone J. 17, 180061. https://doi.org/10.2136/vzj2018.03.0061
- Huete, A.R., Didan, K., Shimabukuro, Y.E., Ratana, P., Saleska, S.R., Hutyra, L.R., Yang, W., Nemani, R.R., Myneni, R., 2006. Amazon rainforests green-up with sunlight in dry season. Geophys. Res. Lett. 33. https://doi.org/10.1029/2005GL025583
- Hunt, E.R., Doraiswamy, P.C., McMurtrey, J.E., Daughtry, C.S.T., Perry, E.M., Akhmedov, B., 2013. A visible band index for remote sensing leaf chlorophyll content at the canopy scale. Int. J. Appl. Earth Obs. Geoinf.. 21, 103–112. https://doi.org/10.1016/j.jag.2012.07.020
- IPCC, 2022: Climate Change 2022: Impacts, Adaptation, and Vulnerability. Contribution of Working Group II to the Sixth Assessment Report of the Intergovernmental Panel on Climate Change (No. 6), 2022. . Cambridge University Press, Cambridge, UK.
- Jasechko, S., Sharp, Z.D., Gibson, J.J., Birks, S.J., Yi, Y., Fawcett, P.J., 2013. Terrestrial water fluxes dominated by transpiration. Nature 496, 347–350. https://doi.org/10.1038/nature11983

- Javaux, M., Couvreur, V., Vanderborght, J., Vereecken, H., 2013. Root Water Uptake: From Three-Dimensional Biophysical Processes to Macroscopic Modeling Approaches. Vadose Zone J. 12. https://doi.org/10.2136/vzj2013.02.0042
- Javaux, M., Schröder, T., Vanderborght, J., Vereecken, H., 2008. Use of a Three-Dimensional Detailed Modeling Approach for Predicting Root Water Uptake. Vadose Zone J. 7, 1079–1088. https://doi.org/10.2136/vzj2007.0115
- Javot, H., Lauvergeat, V., Santoni, V., Martin-Laurent, F., Güçlü, J., Vinh, J., Heyes, J., Franck, K.I., Schäffner, A.R., Bouchez, D., Maurel, C., 2003. Role of a Single Aquaporin Isoform in Root Water Uptake. The Plant Cell 15, 509–522. https://doi.org/10.1105/tpc.008888
- Johnson, S.L., Henshaw, D., Downing, G., Wondzell, S., Schulze, M., Kennedy, A., Cohn, G., Schmidt, S.A., Jones, J.A., 2021. Longterm hydrology and aquatic biogeochemistry data from H. J. Andrews Experimental Forest, Cascade Mountains, Oregon. Hydrol. Process. 35, e14187. https://doi.org/10.1002/hyp.14187
- Joseph, J., Luster, J., Bottero, A., Buser, N., Baechli, L., Sever, K., Gessler, A., 2021. Effects of *crought on nitrogen uptake and carbon dynamics in trees.* Tree Physiol. 41, 927–943. https://doi.org/10.1093/treephys/tpa/146
- Kaldenhoff, R., Ribas-Carbo, M., Sans, J.F., Lovisolo, C., Heckwolf, M., Uehlein, N. 200². Aquaporins and plant water balance. Plant Cell Environ. 31, 658–666. https://doi.org/10.1111/j.1365-3040.2008.0179².x
- Kattge, J., 2022. Root traits catching up. New Phytol 235, 821-823. https://doi.org/10.111/nph.18191
- Keitel, C., Adams, M.A., Holst, T., Matzarakis, A., Mayer, H., Rennenbers, H. GEßLER, A., 2003. Carbon and oxygen isotope composition of organic compounds in the phloem sap provides a non 'erm measure for stomatal conductance of European beech (Fagus sylvatica L.). Plant, Cell & Environment 26, 115' – J. 68. https://doi.org/10.1046/j.1365-3040.2003.01040.x
- Ketcheson, S.J., Price, J.S., Sutton, O., Sutherland, G., Kessel, E., Prone, T.M., 2017. The hydrological functioning of a constructed fen wetland watershed. Sci. Total Environ. 603–604, 592–601. https://doi.org/10.1016/j.scitotenv.2017.06.101
- Kim, M., Volkmann, T.H.M., Wang, Y., Meira Neto, A.A., M. 98, K., Harman, C.J., Troch, P.A., 2022. Direct Observation of Hillslope Scale StorAge Selection Functions in Experimental Hydroglogic Systems: Geomorphologic Structure and Preferential Discharge of Old Water. Water Resour. Res 58, e2020WR0_959. https://doi.org/10.1029/2020WR028959
- Kirchner, J.W., Allen, S.T., 2020. Seasonal partition ng o. precipitation between streamflow and evapotranspiration, inferred from endmember splitting analysis. Hydrol. Earth 2 st. 5c., 24, 17–39. https://doi.org/10.5194/hess-24-17-2020
- Klaus, J., McDonnell, J.J., 2013. Hydrogr, ph eparation using stable isotopes: Review and evaluation. J Hydrol. 505, 47–64. https://doi.org/10.1016/j.jhydrol.201. 09.006
- Kleidon, A., 2004. Global Datasets of Roo ing Zone Depth Inferred from Inverse Methods. Journal of Climate 17, 2714–2722. https://doi.org/10.1175/152°-0-42,2J04)017<2714:GDORZD>2.0.CO;2
- Knigh, A.H., Boggie, R., Shephe, 1, 1672. The effect of ground water level on water movement in peat: a study using tritiated water. J Appl Ecol 633–641.
- Knighton, J., Souter-Kline, V., Volkmann, T., Troch, P.A., Kim, M., Harman, C.J., Morris, C., Buchanan, B., Walter, M.T., 2019. Seasonal and Topographic Variations in Ecohydrological Separation Within a Small, Temperate, Snow-Influenced Catchment. Water Resour. Res 55, 6417–6435. https://doi.org/10.1029/2019WR025174
- Koeniger, P., Gaj, M., Beyer, M., Himmelsbach, T., 2016. Review on soil water isotope-based groundwater recharge estimations. Hydrol. Process. 30, 2817–2834. https://doi.org/10.1002/hyp.10775
- Koeniger, P., Leibundgut, C., Link, T., Marshall, J.D., 2010. Stable isotopes applied as water tracers in column and field studies. Org. Geochem., Stable Isotopes in Biogeosciences (III) 41, 31–40. https://doi.org/10.1016/j.orggeochem.2009.07.006
- Kolka, R., Sebestyen, S., Verry, E.S., Brooks, K. (Eds.), 2011. Peatland Biogeochemistry and Watershed Hydrology at the Marcell Experimental Forest. CRC Press, Boca Raton. https://doi.org/10.1201/b10708
- Kübert, A., Dubbert, M., Bamberger, I., Kühnhammer, K., Beyer, M., van Haren, J., Bailey, K., Hu, J., Meredith, L.K., Nemiah Ladd, S., Werner, C., 2022. Tracing plant source water dynamics during drought by continuous transpiration measurements: an in-situ stable isotope approach. Plant Cell Environ. online first. https://doi.org/10.1111/pce.14475

- Kübert, A., Paulus, S., Dahlmann, A., Werner, C., Rothfuss, Y., Orlowski, N., Dubbert, M., 2020. Water Stable Isotopes in Ecohydrological Field Research: Comparison Between In Situ and Destructive Monitoring Methods to Determine Soil Water Isotopic Signatures. Front. Plant Sci. 11. https://doi.org/10.3389/fpls.2020.00387
- Kühnhammer, K., Dahlmann, A., Iraheta, A., Gerchow, M., Birkel, C., Marshall, J.D., Beyer, M., 2022. Continuous in situ measurements of water stable isotopes in soils, tree trunk and root xylem: Field approval. Rapid Communications in Mass Spectrometry 36, e9232. https://doi.org/10.1002/rcm.9232
- Kühnhammer, K., Kübert, A., Brüggemann, N., Diaz, P.D., Dusschoten, D. van, Javaux, M., Merz, S., Vereecken, H., Dubbert, M., Rothfuss, Y., 2020. Investigating the root plasticity response of Centaurea jacea to soil water availability changes from isotopic analysis. New Phytol. 226, 98–110. https://doi.org/10.1111/nph.16352
- Kuppel, S., Tetzlaff, D., Maneta, M.P., Soulsby, C., 2020. Critical Zone Storage Controls on tl e Water Ages of Ecohydrological Outputs. Geophys. Res. Lett. 47, e2020GL088897. https://doi.org/10.1029/2020GL088897
- Lambers, H., Poorter, H., 1992. Inherent Variation in Growth Rate Between Higher Plants: A Search for Physiological Causes and Ecological Consequences, in: Begon, M., Fitter, A.H. (Eds.), Advances in Ecological Causes and Press, pp. 187–261. https://doi.org/10.1016/S0065-2504(08)60148-8
- Lang, F., Bauhus, J., Frossard, E., George, E., Kaiser, K., Kaupenjohann, M., Krüge J., Matzner, E., Polle, A., Prietzel, J., Rennenberg, H., Wellbrock, N., 2016. Phosphorus in forest ecosystems: New insig! (S 1. 7m) an ecosystem nutrition perspective. J. Plant. Nutr. Soil Sci. 179, 129–135. https://doi.org/10.1002/jpln.201500541
- Lang, F., Krüger, J., Kaiser, K., Bol, R., Loeppmann, S., 2021. Editorial[.] Changes in Forest Ecosystem Nutrition. Frontiers in Forests and Global Change 4.
- Lee, X., Sargent, S., Smith, R., Tanner, B., 2005. In Situ Measuren. int or the Water Vapor ¹⁸O/¹⁶O Isotope Ratio for Atmospheric and Ecological Applications. J Atmos Ocean Technol. 2, 55 –56. https://doi.org/10.1175/JTECH1719.1
- Lehmann, M.M., Goldsmith, G.R., Mirande-Ney, C., Weigt, R.L. Schönbeck, L., Kahmen, A., Gessler, A., Siegwolf, R.T.W., Saurer, M., 2020. The ¹⁸O-signal transfer from water vapur to lear water and assimilates varies among plant species and growth forms. Plant Cell Environ. 43, 510–523. https://doi.or~/10.1111/pce.13682
- Leinonen, I., Grant, O.M., Tagliavia, C.P.P., Chaves, N.M., Jones, H.G., 2006. Estimating stomatal conductance with thermal imagery. Plant Cell Environ. 29, 1508–1518. https://cji.org/10.1111/j.1365-3040.2006.01528.x
- Leinonen, I., Jones, H.G., 2004. Combining to rma. and visible imagery for estimating canopy temperature and identifying plant stress. J. Exp. Bot. 55, 1423–1431. https://d.vi.org/10.1093/jxb/erh146
- Li, Y., Ma, Y., Song, X., Wang, L., Han, Δ., 2021. A δ²H offset correction method for quantifying root water uptake of riparian trees. J. Hydrol. 593, 125811. https://doi.org/10.1016/j.jhydrol.2020.125811
- Libby, L.M., Pandolfi, L.J., Payto, F..., Marshall, J., Becker, B., Giertz-Sienbenlist, V., 1976. Isotopic tree thermometers. Nature 261, 284–288. https://doi.org/10 1038/261284a0
- Likens, G.E., 2013. Biogeochemistry of a Forested Ecosystem, 3rd ed. Springer, New York, USA.
- Limm, E.B., Simonin, K.A., Bothman, A.G., Dawson, T.E., 2009. Foliar water uptake: a common water acquisition strategy for plants of the redwood forest. Oecologia 161, 449–459. https://doi.org/10.1007/s00442-009-1400-3
- Liu, H., Forsmann, D.M., Kjærgaard, C., Saki, H., Lennartz, B., 2017. Solute Transport Properties of Fen Peat Differing in Organic Matter Content. J. Environ. Qual. 46, 1106–1113. https://doi.org/10.2134/jeq2017.01.0031
- Llorens, P., Latron, J., Carlyle-Moses, D.E., N\u00e4the, K., Chang, J.L., Nanko, K., Iida, S., Levia, D.F., 2022. Stemflow infiltration areas into forest soils around American beech (Fagus grandifolia Ehrh.) trees. Ecohydrology 15, e2369. https://doi.org/10.1002/eco.2369
- Ludovisi, R., Tauro, F., Salvati, R., Khoury, S., Mugnozza Scarascia, G., Harfouche, A., 2017. UAV-Based Thermal Imaging for High-Throughput Field Phenotyping of Black Poplar Response to Drought. Front. Plant Sci. 8.
- Mahindawansha, A., Orlowski, N., Kraft, P., Rothfuss, Y., Racela, H., Breuer, L., 2018. Quantification of plant water uptake by water stable isotopes in rice paddy systems. Plant Soil 429, 281–302. https://doi.org/10.1007/s11104-018-3693-7

- Makowski, V., Julich, S., Feger, K.-H., Julich, D., 2020. Soil Phosphorus Translocation via Preferential Flow Pathways: A Comparison of Two Sites With Different Phosphorus Stocks. Front. for. glob. change. 3.
- Małoszewski, P., Zuber, A., 1982. Determining the turnover time of groundwater systems with the aid of environmental tracers: 1. Models and their applicability. J. Hydrol. 57, 207–231. https://doi.org/10.1016/0022-1694(82)90147-0
- Marshall, J.D., Cuntz, M., Beyer, M., Dubbert, M., Kuehnhammer, K., 2020. Borehole Equilibration: Testing a New Method to Monitor the Isotopic Composition of Tree Xylem Water in situ. Front. Plant Sci. 11. https://doi.org/10.3389/fpls.2020.00358
- Marshall, J.D., Monserud, R.A., 2006. Co-occurring species differ in tree-ring δ¹⁸O trends. Tree Physiol. 26, 1055–1066. https://doi.org/10.1093/treephys/26.8.1055
- Martínez-Vilalta, J., Poyatos, R., Aguadé, D., Retana, J., Mencuccini, M., 2014. A new look *et water transport regulation in plants.* New Phytol. 204, 105–115. https://doi.org/10.1111/nph.12912
- Marzahn, P., Flade, L., Sanchez-Azofeifa, A., 2020. Spatial Estimation of the Latent H at Yux in a Tropical Dry Forest by Using Unmanned Aerial Vehicles. Forests 11, 604. https://doi.org/10.3390/f11060604
- Mazzocchi, F., 2019. Scientific research across and beyond disciplines Challenge; and opportunities of interdisciplinarity. EMBO reports, Science & Society 20, e47682. https://doi.org/10.15252/embr.2019.17662
- McCarter, C.P.R., Rezanezhad, F., Gharedaghloo, B., Price, J.S., Van Cappelle 1, F. 2019. Transport of chloride and deuterated water in peat: The role of anion exclusion, diffusion, and anion adsorption in a d al porosity organic media. J. Contam. Hydrol. 225, 103497. https://doi.org/10.1016/j.jconhyd.2019.103497
- McCormick, E.L., Dralle, D.N., Hahm, W.J., Tune, A.K., Schmidt, L.N., Ch. dwick, K.D., Rempe, D.M., 2021. Widespread woody plant use of water stored in bedrock. Nature 597, 225–229. https://doi.org/10.1038/s41586-021-03761-3
- McDonnell, J.J., 2014. The two water worlds hypothesis: ecc ydrc ogical separation of water between streams and trees? WIREs Water 1, 323–329. https://doi.org/10.1002/wat2.1027
- McGuire, K.J., McDonnell, J.J., 2006. A review and evaluation of catchment transit time modeling. J. Hydrol. 330, 543-563. https://doi.org/10.1016/j.jhydrol.2006.04.020
- Meerveld, H.J. van, Fischer, B.M.C., Rinderer, M., Stah 1, ¹1., Seibert, J., 2018. Runoff generation in a pre-alpine catchment: A discussion between a tracer and a shallow groundwater 'vorologist. Cuad. Investig. Geogr. 44, 429–452. https://doi.org/10.18172/cig.3349
- Mennekes, D., Rinderer, M., Seeger, S., O. wsk, N., 2021. Ecohydrological travel times derived from in situ stable water isotope measurements in trees during a semi-controlled pot experiment. Hydrol. Earth Syst. Sci. 25, 4513–4530. https://doi.org/10.5194/hess-25 4513 2021
- Meunier, F., Draye, X., Vanderborg it, J., Javaux, M., Couvreur, V., 2017. A hybrid analytical-numerical method for solving water flow equations in root hydra. 'ic. "cb".ectures. Appl. Math. Model. 52, 648–663. https://doi.org/10.1016/j.apm.2017.08.011
- Milcu, A., Eugster, W., Bachmann, D., Guderle, M., Roscher, C., Gockele, A., Landais, D., Ravel, O., Gessler, A., Lange, M., Ebeling, A., Weisser, W.W., Roy, J., Hildebrandt, A., Buchmann, N., 2016. Plant functional diversity increases grassland productivity-related water vapor fluxes: an Ecotron and modeling approach. Ecology 97, 2044–2054. https://doi.org/10.1890/15-1110.1
- Millar, C., Janzen, K., Nehemy, M.F., Koehler, G., Hervé-Fernández, P., Wang, H., Orlowski, N., Barbeta, A., McDonnell, J.J., 2022. On the urgent need for standardization in isotope-based ecohydrological investigations. Hydrol. Process. 36, e14698. https://doi.org/10.1002/hyp.14698
- Millar, C., Pratt, D., Schneider, D.J., McDonnell, J.J., 2018. A comparison of extraction systems for plant water stable isotope analysis. Rapid Commun. Mass Spectrom. 32, 1031–1044. https://doi.org/10.1002/rcm.8136
- Nehemy, M.F., Benettin, P., Asadollahi, M., Pratt, D., Rinaldo, A., McDonnell, J.J., 2021. Tree water deficit and dynamic source water partitioning. Hydrol. Process. 35, e14004. https://doi.org/10.1002/hyp.14004
- Nightingale, A., 2009. Triangulation, in: Kitchin, R., Thrift, N. (Eds.), International Encyclopedia of Human Geography. Elsevier, Oxford, pp. 489–492. https://doi.org/10.1016/B978-008044910-4.00552-6

- Nijzink, R., Hutton, C., Pechlivanidis, I., Capell, R., Arheimer, B., Freer, J., Han, D., Wagener, T., McGuire, K., Savenije, H., Hrachowitz, M., 2016. The evolution of root-zone moisture capacities after deforestation: a step towards hydrological predictions under change? Hydrol. Earth Syst. Sci. 20, 4775–4799. https://doi.org/10.5194/hess-20-4775-2016
- Nuttle, W.K., 2002. Eco-hydrology's past and future in focus. Eos, Transactions American Geophysical Union 83, 205–212. https://doi.org/10.1029/2002EO000138
- Oerter, E.J., Perelet, A., Pardyjak, E., Bowen, G., 2017. Membrane inlet laser spectroscopy to measure H and O stable isotope compositions of soil and sediment pore water with high sample throughput. Rapid Commun. Mass Spectrom. 31, 75–84. https://doi.org/10.1002/rcm.7768
- Oldeland, J., Große-Stoltenberg, A., Naftal, L., Strohbach, B.J., 2017. The Potential of UAV Derived Image Features for Discriminating Savannah Tree Species, in: Díaz-Delgado, R., Lucas, R., Hurford, C. (Eds.), 'he Roles of Remote Sensing in Nature Conservation: A Practical Guide and Case Studies. Springer Internation...' Publishing, Cham, pp. 183–201. https://doi.org/10.1007/978-3-319-64332-8_10
- Onishi, M., Ise, T., 2021. Explainable identification and mapping of trees using UAV PCb image and deep learning. Sci Rep 11, 903. https://doi.org/10.1038/s41598-020-79653-9
- Orlowski, N., Breuer, L., Angeli, N., Boeckx, P., Brumbt, C., Cook, C.S., Dubert, M., Dyckmans, J., Gallagher, B., Gralher, B., Herbstritt, B., Hervé-Fernández, P., Hissler, C., Koeniger, P., Legout, A., Macdonald, C.J., Oyarzún, C., Redelstein, R., Seidler, C., Siegwolf, R., Stumpp, C., Thomsen, S., Weiler, M., Werner, C. McDonnell, J.J., 2018. Inter-laboratory comparison of cryogenic water extraction systems for stable isotope analysis for scill water. Hydrol. Earth Syst. Sci. 22, 3619–3637. https://doi.org/10.5194/hess-22-3619-2018
- Orlowski, N., Breuer, L., McDonnell, J.J., 2016a. Critical issues with an ogenic extraction of soil water for stable isotope analysis. Ecohydrology 9, 1–5. https://doi.org/10.1002/eco.172
- Orlowski, N., Frede, H.-G., Brüggemann, N., Breuer, L., 201. validation and application of a cryogenic vacuum extraction system for soil and plant water extraction for isotope analysis. J. Sc. S. Sens. Syst. 2, 179–193. https://doi.org/10.5194/jsss-2-179-2013
- Orlowski, N., Pratt, D.L., McDonnell, J.J., 2019. Intercomposition of soil pore water extraction methods for stable isotope analysis and interpretation of hillslope runoff sources. H drc., Process. 33, 2939–2954. https://doi.org/10.1002/hyp.13539
- Orlowski, N., Pratt, D.L., McDonnell, J.J., 201 (b. Intercomparison of soil pore water extraction methods for stable isotope analysis. Hydrol. Process. 30, 3434–3449. http:// ajoi.org/10.1002/hyp.10870
- Palladino, M. A.: Ecology and field biology. 2a d., Harper & Row, New York, xii, 850 pp., p. 251, 1974.
- Pangle, L.A., Klaus, J., Berman, E.S.F. C τta M., McDonnell, J.J., 2013. A new multisource and high-frequency approach to measuring δ²H and δ¹⁸O in hydrologic al fic 'd studies. Water Resour. Res. 49, 7797–7803. https://doi.org/10.1002/2013WR013743
- Parnell, A., 2008. SIAR: stable isour per unalysis in R. http://cran. r-project. org/web/packages/siar/index. html.
- Pavoni, M., Boaga, J., Carrera, A Juecco, G., Carturan, L., Zumiani, M., 2022. Brief communication: Mountain permafrost acts as an aquiclude during an infiltration experiment monitored with ERT time-lapse measurements. EGUsphere 1–8. https://doi.org/10.5194/egusphere-2022-860
- Penna, D., Hopp, L., Scandellari, F., Allen, S.T., Benettin, P., Beyer, M., Geris, J., Klaus, J., Marshall, J.D., Schwendenmann, L., Volkmann, T.H.M., von Freyberg, J., Amin, A., Ceperley, N., Engel, M., Frentress, J., Giambastiani, Y., McDonnell, J.J., Zuecco, G., Llorens, P., Siegwolf, R.T.W., Dawson, T.E., Kirchner, J.W., 2018. Ideas and perspectives: Tracing terrestrial ecosystem water fluxes using hydrogen and oxygen stable isotopes – challenges and opportunities from an interdisciplinary perspective. Biogeosciences 15, 6399–6415. https://doi.org/10.5194/bg-15-6399-2018
- Peñuelas, J., Garbulsky, M.F., Filella, I., 2011. Photochemical reflectance index (PRI) and remote sensing of plant CO₂ uptake. New Phytol. 191, 596–599. https://doi.org/10.1111/j.1469-8137.2011.03791.x
- Piayda, A., Dubbert, M., Siegwolf, R., Cuntz, M., Werner, C., 2017. Quantification of dynamic soil–vegetation feedbacks following an isotopically labelled precipitation pulse. Biogeosciences 14, 2293–2306. https://doi.org/10.5194/bg-14-2293-2017

- Pinos, J., Latron, J., Nanko, K., Levia, D.F., Llorens, P., 2020. Throughfall isotopic composition in relation to drop size at the intra-event scale in a Mediterranean Scots pine stand. Hydrol. Earth Syst. Sci. 24, 4675–4690. https://doi.org/10.5194/hess-24-4675-2020
- Poca, M., Coomans, O., Urcelay, C., Zeballos, S.R., Bodé, S., Boeckx, P., 2019. Isotope fractionation during root water uptake by Acacia caven is enhanced by arbuscular mycorrhizas. Plant Soil. https://doi.org/10.1007/s11104-019-04139-1
- Price, J.S., McLaren, R.G., Rudolph, D.L., 2010. Landscape restoration after oil sands mining: conceptual design and hydrological modelling for fen reconstruction. Int. J. Min. Reclam. 24, 109–123. https://doi.org/10.1080/17480930902955724
- Queloz, P., Bertuzzo, E., Carraro, L., Botter, G., Miglietta, F., Rao, P.S.C., Rinaldo, A., 2015. Transport of fluorobenzoate tracers in a vegetated hydrologic control volume: 1. Experimental results. Water Resour. Res 51, 2773–2792. https://doi.org/10.1002/2014WR016433
- Reddy, C.S., 2021. Remote sensing of biodiversity: what to measure and monitor from space \bigcirc species? Biodivers Conserv 30, 2617–2631. https://doi.org/10.1007/s10531-021-02216-5
- Ridde, V., Benmarhnia, T., Bonnet, E., Bottger, C., Cloos, P., Dagenais, C., Allegri, M.L Ne ot, A., Queuille, L., Sarker, M., 2019. Climate change, migration and health systems resilience Need for interdisciplinary research. https://doi.org/10.12688/f1000research.17559.2
- Rinaldo, A., Benettin, P., Harman, C.J., Hrachowitz, M., McGuire, K.J., van der Velde, Y., Bertuzzo, E., Botter, G., 2015. Storage selection functions: A coherent framework for quantifying how catc⁴ ment store and release water and solutes. Water Resour. Res. 51, 4840–4847. https://doi.org/10.1002/2015WR017273
- Rinderer, M., Krüger, J., Lang, F., Puhlmann, H., Weiler, M., 2021. Su'su lace flow and phosphorus dynamics in beech forest hillslopes during sprinkling experiments: how fast is phosphorus replyn. 'ded' Biogeosciences 18, 1009–1027. https://doi.org/10.5194/bg-18-1009-2021
- Rode, M., Wade, A.J., Cohen, M.J., Hensley, R.T., Bowes, 1.J. Kirchner, J.W., Arhonditsis, G.B., Jordan, P., Kronvang, B., Halliday, S.J., Skeffington, R.A., Rozemeijer, J.C., Aubert, A.H. Rinke, K., Jomaa, S., 2016. Sensors in the Stream: The High-Frequency Wave of the Present. Environ. Sci. Technol. 50, 10297–10307. https://doi.org/10.1021/acs.est.6b02155
- Rothfuss, Y., Braud, I., Le Moine, N., Biron, P., Dure d, '-L., Vauclin, M., Bariac, T., 2012. Factors controlling the isotopic partitioning between soil evaporation and plant transpir do :: Assessment using a multi-objective calibration of SiSPAT-Isotope under controlled conditions. J Hydrol. 442–44 , 7, '-oo. https://doi.org/10.1016/j.jhydrol.2012.03.041
- Rothfuss, Y., Javaux, M., 2017. Reviews and synth see: Isotopic approaches to quantify root water uptake: a review and comparison of methods. Biogeosciences 14, 2195–22. 4. https://doi.org/10.5194/bg-14-2199-2017
- Rothfuss, Y., Merz, S., Vanderborght, J., Yorn es, N., Weuthen, A., Pohlmeier, A., Vereecken, H., Brüggemann, N., 2015. Long-term and high-frequency non-destructive monitoring of water stable isotope profiles in an evaporating soil column. Hydrol. Earth Syst. Sci. 19, 4067–4080. htt, s:// 'oi.c.g/10.5194/hess-19-4067-2015
- Rothfuss, Y., Quade, M., Brüggema n, N., Graf, A., Vereecken, H., Dubbert, M., 2021. Reviews and syntheses: Gaining insights into evapotranspiration partitioning with novel isotopic monitoring methods. Biogeosciences 18, 3701–3732. https://doi.org/10.5194/bg-18-3701-2021
- Rothfuss, Y., Vereecken, H., Brüggemann, N., 2013. Monitoring water stable isotopic composition in soils using gas-permeable tubing and infrared laser absorption spectroscopy. Water Resour. Res 49, 1–9. https://doi.org/10.1002/wrcr.20311
- Sakurai-Ishikawa, J., Murai-Hatano, M., Hayashi, H., Ahamed, A., Fukushi, K., Matsumoto, T., Kitagawa, Y., 2011. Transpiration from shoots triggers diurnal changes in root aquaporin expression. Plant Cell Environ. 34, 1150–1163. https://doi.org/10.1111/j.1365-3040.2011.02313.x
- Scheidegger, Y., Saurer, M., Bahn, M., Siegwolf, R., 2000. Linking stable oxygen and carbon isotopes with stomatal conductance and photosynthetic capacity: a conceptual model. Oecologia 125, 350–357. https://doi.org/10.1007/s004420000466
- Schmidt-Walter, P., Trotsiuk, V., Meusburger, K., Zacios, M., Meesenburg, H., 2020. Advancing simulations of water fluxes, soil moisture and drought stress by using the LWF-Brook90 hydrological model in R. Agric For Meteorol. 291, 108023. https://doi.org/10.1016/j.agrformet.2020.108023

- Seeger, S., Weiler, M., 2023. Dye tracer aided investigation of xylem water transport velocity distributions. EGUsphere 1–19. https://doi.org/10.5194/egusphere-2022-1492
- Seeger, S., Weiler, M., 2021. Temporal dynamics of tree xylem water isotopes: in situ monitoring and modeling. Biogeosciences 18, 4603–4627. https://doi.org/10.5194/bg-18-4603-2021
- Seibert, J., Bishop, K., Rodhe, A., McDonnell, J.J., 2003. Groundwater dynamics along a hillslope: A test of the steady state hypothesis. Water Resour. Res. 39, n/a-n/a. https://doi.org/10.1029/2002WR001404
- Silva, L.C.R., Lambers, H., 2021. Soil-plant-atmosphere interactions: structure, function, and predictive scaling for climate change mitigation. Plant Soil 461, 5–27. https://doi.org/10.1007/s11104-020-04427-1
- Sohrt, J., Uhlig, D., Kaiser, K., von Blanckenburg, F., Siemens, J., Seeger, S., Frick, D.A., Krüger, J., Lang, F., Weiler, M., 2019. Phosphorus Fluxes in a Temperate Forested Watershed: Canopy Leaching, Runot, Sources, and In-Stream Transformation. Front. for. glob. change. 2.
- Soulsby, C., Birkel, C., Geris, J., Dick, J., Tunaley, C., Tetzlaff, D., 2015. Stream water age distr butions controlled by storage dynamics and nonlinear hydrologic connectivity: Modeling with high-resc.utic isotope data. Water Resour. Res. https://doi.org/10.1002/2015WR017888
- Spencer, S.A., van Meerveld, H.J., 2016. Double funnelling in a mature coastal Pritish. Columbia forest: spatial patterns of stemflow after infiltration. Hydrol. Process. 30, 4185–4201. https://doi.org/10.1002/. p.10.36
- Sprenger, M., Carroll, R.W.H., Dennedy-Frank, J., Siirila-Woodburn, E.R., N. wco. ver, M.E., Brown, W., Newman, A., Beutler, C., Bill, M., Hubbard, S.S., Williams, K.H., 2022. Variability of Sno v a.d Rainfall Partitioning Into Evapotranspiration and Summer Runoff Across Nine Mountainous Catchryn. Geophys. Res. Lett. 49, e2022GL099324. https://doi.org/10.1029/2022GL099324
- Sprenger, M., Stumpp, C., Weiler, M., Aeschbach, W., Alle. S⁻., Benettin, P., Dubbert, M., Hartmann, A., Hrachowitz, M., Kirchner, J.W., McDonnell, J.J., Orlowski, N., Penna, D., Pfan, S., Rinderer, M., Rodriguez, N., Schmidt, M., Werner, C., 2019. The Demographics of Water: A Review of Water Ages in the Critical Zone. Rev. Geophys. 57, 800–834. https://doi.org/10.1029/2018RG000633
- Sprenger, M., Tetzlaff, D., Buttle, J., Laudon, H., Leist ett. H., Mitchell, C.P.J., Snelgrove, J., Weiler, M., Soulsby, C., 2018. Measuring and Modeling Stable Isotopes of Mobile and Buik Soil Water. Vadose Zone J. 17, 1–18. https://doi.org/10.2136/vzj2017.08.0149
- Stähli, M., Seibert, J., Kirchner, J.W., von ^{*} eyberg, J., van Meerveld, I., 2021. Hydrological trends and the evolution of catchment research in the Alptal valley, cent. ¹Sv⁺ itzerland. Hydrol. Process. 35, e14113. https://doi.org/10.1002/hyp.14113
- Staudinger, M., Stoelzle, M., Cochand, F., Sei¹ ert, J., Weiler, M., Hunkeler, D., 2019. Your work is my boundary condition!: Challenges and approaches for a closs⁻ collaboration between hydrologists and hydrogeologists. J Hydrol. 571, 235–243. https://doi.org/10.1016.⁻ ih, ⁴rol 2019.01.058
- Stember, M., 1991. Advancing the social sciences through the interdisciplinary enterprise. Soc Sci J 28, 1–14. https://doi.org/10.1016/0.02-3319(91)90040-B
- Stocker, B.D., Tumber-Dávila, S.J., Konings, A.G., Anderson, M.C., Hain, C., Jackson, R.B., 2023. Global patterns of water storage in the rooting zones of vegetation. Nat. Geosci. 16, 250–256. https://doi.org/10.1038/s41561-023-01125-2
- Stockinger, M.P., Lücke, A., Vereecken, H., Bogena, H.R., 2017. Accounting for seasonal isotopic patterns of forest canopy intercepted precipitation in streamflow modeling. J Hydrol. 555, 31–40. https://doi.org/10.1016/j.jhydrol.2017.10.003
- Sun, P., Wahbi, S., Tsonev, T., Haworth, M., Liu, S., Centritto, M., 2014. On the Use of Leaf Spectral Indices to Assess Water Status and Photosynthetic Limitations in Olea europaea L. during Water-Stress and Recovery. PLOS ONE 9, e105165. https://doi.org/10.1371/journal.pone.0105165
- Sutanto, S.J., van den Hurk, B., Dirmeyer, P.A., Seneviratne, S.I., Röckmann, T., Trenberth, K.E., Blyth, E.M., Wenninger, J., Hoffmann, G., 2014. HESS Opinions: A perspective on isotope versus non-isotope approaches to determine the contribution of transpiration to total evaporation. Hydrol. Earth Syst. Sci. 18, 2815–2827. https://doi.org/10.5194/hess-18-2815-2014

- Sutton, O.F., Price, J.S., 2022. Projecting the hydrochemical trajectory of a constructed fen watershed: Implications for long-term wetland function. Sci. Total Environ. 847, 157543. https://doi.org/10.1016/j.scitotenv.2022.157543
- Torres, C., Gitau, M.W., Paredes-Cuervo, D., Engel, B., 2022. Evaluation of sampling frequency impact on the accuracy of water quality status as determined considering different water quality monitoring objectives. Environ Monit Assess 194, 489. https://doi.org/10.1007/s10661-022-10169-7
- Treydte, K., Lehmann, M.M., Wyczesany, T., Pfautsch, S., 2021. Radial and axial water movement in adult trees recorded by stable isotope tracing. Tree Physiol. 41, 2248–2261. https://doi.org/10.1093/treephys/tpab080
- Van Stan, J.T., Allen, S.T., 2020. What We Know About Stemflow's Infiltration Area. Front. for. glob. change 3.
- Volkmann, T.H.M., Haberer, K., Gessler, A., Weiler, M., 2016a. High-resolution isotope measurements resolve rapid ecohydrological dynamics at the soil-plant interface. New Phytol 210, 839–849. https://doi.org/10.111. hph.13868
- Volkmann, T.H.M., Kühnhammer, K., Herbstritt, B., Gessler, A., Weiler, M., 2016b. A theta d for in situ monitoring of the isotope composition of tree xylem water using laser spectroscopy. Plant Cell Environ. 39, 2055–2063. https://doi.org/10.1111/pce.12725
- Volkmann, T.H.M., Weiler, M., 2014. Continual in situ monitoring of pore water stable isotoj es in the subsurface. Hydrol. Earth Syst. Sci. 18, 1819–1833. https://doi.org/10.5194/hess-18-1819-2014
- von Freyberg, J., Studer, B., Kirchner, J.W., 2017. A lab in the field: high-frequency maysis of water quality and stable isotopes in stream water and precipitation. Hydrol. Earth Syst. Sci. 21, 1721–1739. https://doi/org/10.5194/hess-21-1721-2017
- Wahl, S., Steen-Larsen, H.C., Reuder, J., Hörhold, M., 2021. Quantifying the Stable Water Isotopologue Exchange Between the Snow Surface and Lower Atmosphere by Direct Flux Mea urum nts. J. Geophys. Res. Atmos. 126, e2020JD034400. https://doi.org/10.1029/2020JD034400
- Wang, X.F., Yakir, D., 2000. Using stable isotopes of wat r in evapotranspiration studies. Hydrol. Process. 14, 1407–1421. https://doi.org/10.1002/1099-1085(20000615)14:8<1° (::AID-HYP992>3.0.CO;2-K
- Wang-Erlandsson, L., Tobian, A., van der Ent, R.J., Fetze I., te Wierik, S., Porkka, M., Staal, A., Jaramillo, F., Dahlmann, H., Singh, C., Greve, P., Gerten, D., Keys, P.W., Gleeson, T. Comell, S.E., Steffen, W., Bai, X., Rockström, J., 2022. A planetary boundary for green water. Nat Rev Earth Environ 1–1. J. t. tp://doi.org/10.1038/s43017-022-00287-8
- Wei, Z., Yoshimura, K., Wang, L., Miralles, D.G., Casechko, S., Lee, X., 2017. Revisiting the contribution of transpiration to global terrestrial evapotranspiration. Geoph /s. Casechko, S., Lett. 44, 2792–2801. https://doi.org/10.1002/2016GL072235
- Weigelt, A., Mommer, L., Andraczek, K., Norse, C.M., Bergmann, J., Bruelheide, H., Fan, Y., Freschet, G.T., Guerrero-Ramírez, N.R., Kattge, J., Kuyper, T.W., Laug Jin, J.C., Meier, I.C., van der Plas, F., Poorter, H., Roumet, C., van Ruijven, J., Sabatini, F.M., Semchenko, M., Sweeney, C., Varverde-Barrantes, O.J., York, L.M., McCormack, M.L., 2021. An integrated framework of plant form and function: the belowground perspective. New Phytol 232, 42–59. https://doi.org/10.1111/nph.17590
- Werner, C., Meredith, L.K., Ladd, S. V., Ingrisch, J., Kübert, A., van Haren, J., Bahn, M., Bailey, K., Bamberger, I., Beyer, M., Blomdahl, D., Byron, J., Daber, E. Deleeuw, J., Dippold, M.A., Fudyma, J., Gil-Loaiza, J., Honeker, L.K., Hu, J., Huang, J., Klüpfel, T., Krechmer, J., Kreuzwieser, J., Kühnhammer, K., Lehmann, M.M., Meeran, K., Misztal, P.K., Ng, W.-R., Pfannerstill, E., Pugliese, G., Purser, G., Roscioli, J., Shi, L., Tfaily, M., Williams, J., 2021. Ecosystem fluxes during drought and recovery in an experimental forest. Science 374, 1514–1518. https://doi.org/10.1126/science.abj6789
- West, A.G., Goldsmith, G.R., Brooks, P.D., Dawson, T.E., 2010. Discrepancies between isotope ratio infrared spectroscopy and isotope ratio mass spectrometry for the stable isotope analysis of plant and soil waters. Rapid Commun. Mass Spectrom. 24, 1948–1954. https://doi.org/10.1002/rcm.4597
- West, A.G., Goldsmith, G.R., Matimati, I., Dawson, T.E., 2011. Spectral analysis software improves confidence in plant and soil water stable isotope analyses performed by isotope ratio infrared spectroscopy (IRIS). Rapid Commun. Mass Spectrom. 25, 2268– 2274. https://doi.org/10.1002/rcm.5126
- Westoby, M., Falster, D.S., Moles, A.T., Vesk, P.A., Wright, I.J., 2002. Plant ecological strategies: some leading dimensions of variation between species. Annu Rev Ecol Evol 33, 125–159. https://doi.org/10.1146/annurev.ecolsys.33.010802.150452

- Woiwode, H., Froese, A., 2021. Two hearts beating in a research centers' chest: how scholars in interdisciplinary research settings cope with monodisciplinary deep structures. Stud. High. Educ. 46, 2230–2244. https://doi.org/10.1080/03075079.2020.1716321
- Wong, S.C., Canny, M.J., Holloway-Phillips, M., Stuart-Williams, H., Cernusak, L.A., Márquez, D.A., Farquhar, G.D., 2022. Humidity gradients in the air spaces of leaves. Nat. Plants 8, 971–978. https://doi.org/10.1038/s41477-022-01202-1
- Xia, J., Zhang, Y., Mu, X., Zuo, Q., Zhou, Y., Zhao, G., 2021. A review of the ecohydrology discipline: Progress, challenges, and future directions in China. J. Geogr. Sci. 31, 1085–1101. https://doi.org/10.1007/s11442-021-1886-0
- Xie, Q., Dash, J., Huang, W., Peng, D., Qin, Q., Mortimer, H., Casa, R., Pignatti, S., Laneve, G., Pascucci, S., Dong, Y., Ye, H., 2018. Vegetation Indices Combining the Red and Red-Edge Spectral Information for Leaf Area Index Retrieval. IEEE J. Sel. Top. Appl. Earth Obs. Remote Sens. 11, 1482–1493. https://doi.org/10.1109/JSTARS.2018.2813281
- Zhao, L., Wang, L., Cernusak, L.A., Liu, X., Xiao, H., Zhou, M., Zhang, S., 2016. Sig ficant Difference in Hydrogen Isotope Composition Between Xylem and Tissue Water in Populus Euphratica Picrt Cell Environ. 39, 1848–1857. https://doi.org/10.1111/pce.12753
- Zhou, T., Šimůnek, J., Braud, I., 2021. Adapting HYDRUS-1D to simulate the t ansport of soil water isotopes with evaporation fractionation. Environ. Model. Softw. 143, 105118. https://doi.org/10.1016/j.e. vsof .2021.105118
- Zhou, T., Šimůnek, J., Braud, I., Nasta, P., Brunetti, G., Liu, Y., 2022. The impact of exportation fractionation on the inverse estimation of soil hydraulic and isotope transport parameters. J. Hydrol. 612, 128101, https://doi.org/10.1016/j.jhydrol.2022.128100
- Zhou, X.-R., Schnepf, A., Vanderborght, J., Leitner, D., Lacointe, A., Vr.eeckon, H., Lobet, G., 2020. CPlantBox, a whole-plant modelling framework for the simulation of water- and carbon-related processes. in silico Plants 2, diaa001. https://doi.org/10.1093/insilicoplants/diaa001
- Zhu, S., Clement, R., McCalmont, J., Davies, C.A., Hill, T. 2023. Suble gap-filling for longer eddy covariance data gaps: A globally validated machine-learning approach for carbon disinde, water, and energy fluxes. Agric For Meteorol 314, 108777. https://doi.org/10.1016/j.agrformet.2021.108777
- Zimmermann, U., Münnich, K.O., Roether, W., Kreutz, W., Schubach, K., Siegel, O., 1966. Tracers Determine Movement of Soil Moisture and Evapotranspiration. Science 152, 16–247. https://doi.org/10.1126/science.152.3720.346
- Zuo, F.-L., Li, X.-Y., Yang, X.-F., Ma, Y.-J., Shi T. Z., Uao, Q.-W., Li, D.-S., Wang, Y., Wang, R.-D., 2021. Linking root traits and soil moisture redistribution under Achnatl. rum colendens using electrical resistivity tomography and dye experiments. Geoderma 386, 114908. https://doi.org/10.101/j.gec/erma.2020.114908
- Zweifel, R., Etzold, S., Basler, D., Bischoft, R., Braun, S., Buchmann, N., Conedera, M., Fonti, P., Gessler, A., Haeni, M., Hoch, G., Kahmen, A., Köchli, R., Maede. M, Nievergelt, D., Peter, M., Peters, R.L., Schaub, M., Trotsiuk, V., Walthert, L., Wilhelm, M., Eugster, W., 2021. free. tet-The Biological Drought and Growth Indicator Network. Front. for. glob. change 4. https://doi.org/10.3385/ ^{cf}gc 202 .776905

view publication sta